




Contract No. 4400026913 | May 30, 2023

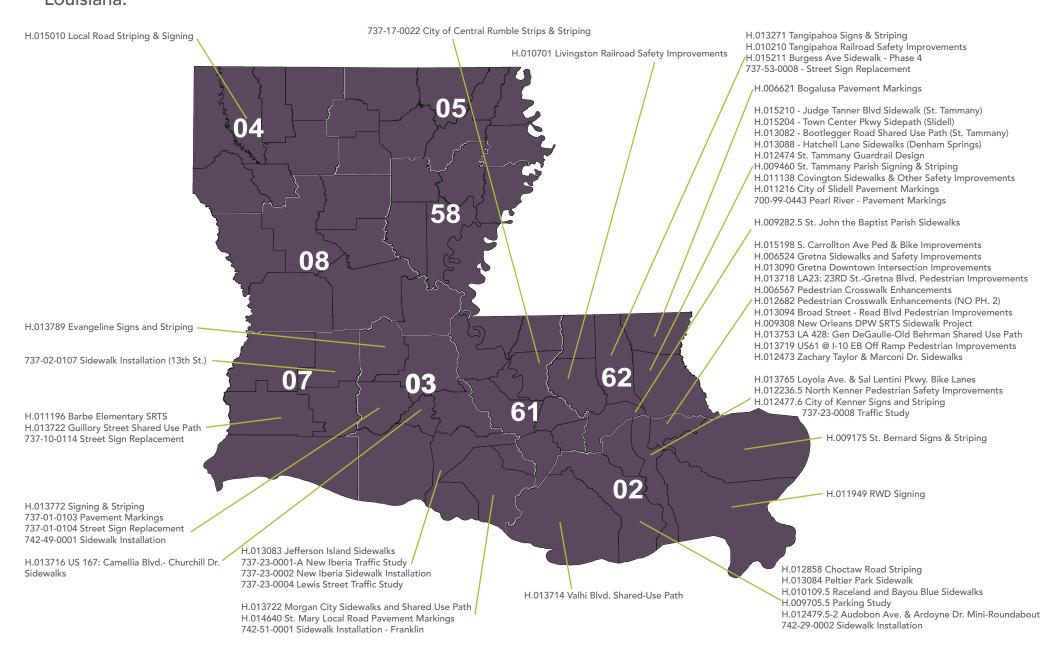
IDIQ CONTRACTS FOR THE DESIGN OF SAFETY PROJECTS

STATEWIDE, LOUISIANA (DISTRICT 04, 05, AND 58)





DE has performed over 60 LADOTD/LPA Safety Projects Task Orders across the State of Louisiana.



DOTD FORM: 24-102

PROPOSAL TO PROVIDE CONSULTANT SERVICES

(Revised January 1, 2023)

Prime consultant shall complete the DOTD Form 24-102 without altering the Form's text; however, the instruction and/or guidance for Sections 12 through 23 can be removed but do not remove Section title and number.

ANY CONSULTANT FAILING TO SUBMIT ANY OF THE INFORMATION REQUIRED ON THE DOTD FORM 24-102, OR PROVIDING INACCURATE INFORMATION ON THE DOTD FORM 24-102, MAY BE CONSIDERED NON-RESPONSIVE.

1.	Contract Name as shown in the advertisement	IDIQ Contracts for the Design of Safety Projects Statewide with Majority of Work in Districts 04, 05, and 58
2.	Contract Number(s) as shown in the advertisement	Contract No. 4400026913
3.	State Project Number(s), if shown in the advertisement	NA
4.	Prime consultant name (name must match as registered with the Louisiana Secretary of State where such registration is required by law)	Digital Engineering & Imaging, Inc.
5.	Prime consultant license number (as registered with the Louisiana Professional Engineering and Land Surveying Board (LAPELS) if registration is required under Louisiana law)	EF.0001828
6.	Prime consultant mailing address	527 West Esplanade Avenue Suite 200 Kenner, Louisiana 70065
7.	Prime consultant physical address (existing or to be established, if location is used as an evaluation criteria)	527 West Esplanade Avenue Suite 200 Kenner, Louisiana 70065
8.	Name, title, phone number, and email address of prime consultant's contract point of contact	Frank Liang, P.E., PTOE Sr. Vice President 504.468.6129 fliang@deii.net
9.	Name, title, phone number, and email address of the official with signing authority for this proposal	Frank Liang, P.E., PTOE Sr. Vice President 504.468.6129 fliang@deii.net

10. This is to certify that all information contained herein is accurate and true, and that the team presently has sufficient staff to perform these services within the designated time frame. By submitting this proposal, proposer certifies that it is not engaged in a boycott of Israel and it will, for the duration of its contract obligations, refrain from a boycott of Israel. Proposer also certifies and agrees that the following information is correct: In preparing its response, the proposer has considered all proposals submitted from qualified, potential subcontractors and suppliers, and has not, in the solicitation, selection, or commercial treatment of any subcontractor or supplier, refused to transact or terminated business activities, or taken other actions intended to limit commercial relations, with a person or entity that is engaging in commercial transactions in Israel or Israeli-controlled territories, with the specific intent to accomplish a boycott or divestment of Israel. The proposer also has not retaliated against any person or other entity for reporting such refusal, termination, or commercially limiting actions. DOTD reserves the right to reject the response of the bidder or proposer if this certification is subsequently determined to be false, and to terminate any contract awarded based on such a false response.	Frank Liang, P.E., PTOE Date: May 30, 2023	
11. If a Disadvantaged Business Enterprise (DBE) goal has been set for	Firm(s):	Firm(s)' %:
this advertisement, indicate which firm(s) will be used to meet the DBE goal and each firm(s)' percentage.	Vectura Consulting Services, LLC	7%

12. Past Performance Evaluation Discipline Table:

Past Performance Evaluation Discipline(s)	% of Overall Contract	Digital Engineering (Prime)	Forte & Tablada (Sub-Surveyor)	Vectura (Sub-Traffic)	ELOS (Sub-Environmental)	Each Discipline must total to 100%
Other (Safety Programs – LRSP SRTPP, SRTS)	70%	100%	0%	0%	0%	100%
Survey	20%	0%	100%	0%	0%	100%
Right-of-way	2%	0%	100%	0%	0%	100%
Traffic	5%	0%	0%	100%	0%	100%
Data Collection	2%	0%	0%	100%	0%	100%
Environmental	1%	0%	0%	0%	100%	100%
Identify the percentage of work for the <u>overall contract</u> to be performed by the prime consultant and each sub-consultant.						
Percent of Contract	100%	70%	22%	7%	1%	100%

13. Firm Size:

Firm name	DOTD Job Classification	Number of personnel committed to this contract	Total number of personnel available in this DOTD Job Classification (if needed)
	Principal	1	7
■ digital	Supervisor - Engineer	2	5
digital engineering	Engineer	3	6
	Engineer Intern	1	2
	CADD - Technician	2	3
	Surveyor	5	5
FURIE	Senior Technician	1	1
FORTE & TABLADA	Instrument Man	2	5
INDEADA	Rodman	2	11
abla	Supervisor	2	2
\\'/	Engineer	4	4
\V	Engineer Intern	1	1
VECTURA	Inspectors	2	2
ke a same a	Environmental Pro	1	2
EI NC.	Biologist/Wetlands	1	3
ME LUJ	Environmental Manager	1	10





14. Organizational Chart





LEGEND

Digital Engineering (DE) Vectura Consulting Services (VE) Forte & Tablada (FT) ELOS Environmental (EL)

- * Traffic Engineering Process and Report Training
- ▼ Active work-zone training certifications
- ¹ Meets MPR 1
- ² Meets MPR 2
- ³ Meets MPR 3
- ⁴ Meets MPR 4
- ⁵ Meets MPR 5

Principal-in-Charge^{1, 2, 3} David LeBreton, P.E., PTOE, PTP, RSP₁
(DE)

Project Manager

1, 2, 3 Frank Liang, P.E., PTOE *▼

(DE)

QA/QC Manager ³ Alan Krouse, P.E. (DE)

Stage 0 Feasibility Studies

PROJECT FEASIBILITY REPORTS

Stephanie Turner, P.E.▼(DE)

Taylor Marino, P.E., PTOE, RSP₁*▼(DE)

Michael Flynn, P.E. *▼(DE)

Stage 1 Planning / Environmental

PERMIT PLANS / PERMIT APPLICATION

Lucas Watkins (EL) Brian Fortson (EL) Cory Ricks (EL)

TRAFFIC STUDIES

⁵ Brin Ferlito, P.E., PTOE *▼(VE)

⁵ Laurence Lambert, II, P.E., PTOE, PTP *▼(VE)

Kristen Gahagan P.E., PTOE, PTP, RSP₁ *▼(VE)

Reece Rodrigue, P.E., PTOE, PTP, RSP₁ *▼(VE)

SURVEYING SERVICES

⁴ Bradley Holleman, P.E., PLS (FT) Ross Wilson, PLS (FT) Jace M. Ricard, PLS (FT) Gerald Middleton, PLS (FT) Brent Campbell (FT)

Stage 3

Design

PRELIMINARY AND FINAL PLANS

Stephanie Turner, P.E.▼(DE) Taylor Marino, P.E.*▼(DE) Michael Flynn, P.E.*▼(DE)

CAD Technicians

Michael Cochran (DE) Donnie Wittke (DE)

Digital Engineering & Imaging, Inc.

Stage 5 Construction

CONSTRUCTION SUPPORT / CONSTRUCTION RELATED ENGINEERING

Frank Liang, P.E., PTOE*▼(DE)
Stephanie Turner, P.E.▼(DE)
Taylor Marino, P.E., PTOE, RSP₁*▼(DE)
Michael Flynn, P.E. *▼ (DE)

SHOP DRAWINGS

Frank Liang, P.E., PTOE*▼(DE)

15. Minimum Personnel Requirements:

MPR No. Do not insert wording from ad	Personnel being used to meet the MPR (Individual(s) may not satisfy more than one MPR unless specifically allowed by Attachment B of the advertisement)	Firm employed by	Type of license and discipline meeting MPR/ certification & number (Ex: PE # - Civil)	State of license	License / certification expiration date
	Frank Liang, P.E., PTOE	digital	P.E. #28549 - Civil PTOE #3362	LA	03.31.2024 11.26.2024
1	David LeBreton, P.E., PTOE, PTP, RSP ₁	digital engineering	P.E. #37176 - Civil PTOE #3333 PTP #661 RSP ₁ #314	LA	09.30.2024 11.26.2024 03.27.2025 07.17.2025
	Frank Liang, P.E., PTOE	digital	P.E. #28549 - Civil PTOE #3362	LA	03.31.2024 11.26.2024
2	David LeBreton, P.E., PTOE, PTP, RSP ₁	digital engineering	P.E. #37176 - Civil PTOE #3333 PTP #661 RSP ₁ #314	LA	09.30.2024 11.26.2024 03.27.2025 07.17.2025
	Alan Krouse, P.E.		P.E. #19391 - Civil	LA	09.30.2023
3	Frank Liang, P.E., PTOE	digital engineering	P.E. #28549 - Civil PTOE #3362	LA	03.31.2024 11.26.2024
	David LeBreton, P.E., PTOE, PTP, RSP ₁		P.E. #37176 - Civil PTOE #3333 PTP #661 RSP ₁ #314	LA	09.30.2024 11.26.2024 03.27.2025 07.17.2025
4	Bradley S. Holleman, P.L.S., P.E.	FORTE & TABLADA	P.E. #47165 - Civil P.L.S. #5082	LA	03.31.2025 09.30.2024
5	Sheelagh Brin Ferlito, P.E., PTOE	\\7	P.E. #25383 - Civil PTOE #932	LA	09.30.2023 09.09.2024
5	Laurence Lambert, P.E., PTOE, PTP	VECTURA	P.E. #29901 - Civil PTOE #1303	LA	03.31.2024 02.03.2026

16. Staff Experience:

Firm employed by digital engineering						
Name Frank Liang, P.E., PTOE		Years of relevant experience with this employer	28			
Title Vice Pre	sident, Principal	Years of relevant experience with other employer(s)	0			
Degree(s) / Years /	Specialization	BS / 1994 / Civil Engineering				
Active registration	number / state / expiration date	PE.0028549 / LA / Exp. 03/2024; PTOE #3362 / LA / Exp. ATSSA Traffic Control Flagger / Exp. 11/2025; Supervisor / LADOTD Traffic Engineering Analysis Process and Report	/ Exp. 11/2025;			
Year registered	1999 Discipline	Civil Engineering				
	rief description of responsibilities.	Project Manager Responsible for Contract Management with project scope, and the management of the develop specifications, and construction support.; Meets MPR No.	oment of scoping reports, plans,			
Experience dates	Experience and qualifications relevan	n Division at Digital Engineering. His experience includes trar				
	agencies. Frank has been involved wi inception of the program nearly 15 ye improvements of pedestrian and bicy	project management for the LADOTD, the Regional Planning th SRTS/SRTPPP and LRSP Programs – which evolved into LA ears ago. He has served as lead engineer for traffic and transporter for traffic and transporter for traffic and transporter of the contest in accordance with ASSHTO, MUTCD and LADOT rogress of all projects within the company in addition to all projects within the company in addition th	ADOTD Safety Design IDIQ – since the portation analysis, safety studies and D requirements. As Chief Engineer, he			
04/23 –	LADOTD H.015010.5: Local Road	Striping and Signing, Bossier, LA				
ongoing						
05/21 – 08/22		arish Curve Signing & Striping, Evangeline, LA				
Project Supervisor in Responsible Charge of the overall management of this signing and striping project. Assentire project process for compliance with the work scope noted in the sponsor's application and the scoping LADOTD. Monitored the technical development of the project plans and compliance with standards. Assisted of design and construction costs for the project. Frank, along with other members of the DE Safety Projects to meetings to assist LADOTD's staff on the development of plan requirements for future signage and striping put these Safety Program projects. From these meetings, the plans developed for this LRSP project were used as signing and striping plan requirements developed for the Safety Program projects.			and the scoping report developed by andards. Assisted in the development Safety Projects team, attended ge and striping plans developed for			
05/21 –	LADOTD H.013083: Iberia Parish .	Jefferson Island Sidewalks, New Iberia, LA				
ongoing		tharge of the overall management of this sidewalk enhance				
	in the review of this LKSP project sc	ope for necessary surveying and traffic services provided l	by the teams subconsultants. Frank			

	provided technical guidance from a traffic engineering aspect for the implementation of the proposed marked crosswalks at key signalized intersections. He also coordinated with the team's surveying and traffic engineering subconsultant for the development of their cost proposal and review of the survey/traffic information submitted.
09/18 –	LADOTD H.013090: Gretna Downtown Intersection, Gretna, LA
ongoing	Project Supervisor in Responsible Charge of the overall management of this pedestrian enhancement, sidewalks, signing and pavement marking project. Assisted throughout the entire project process for the development of the scoping report and compliance with the work scope noted in the sponsor's application. Monitored the technical development of the project plans and compliance with ADA guidelines considering the limited ROW along the project and the existing extreme elevation differences noted in the field. Frank also coordinated with the development of innovative solutions to maintain the flow of stormwater runoff to the historic drainage structures along this SRTPP project.
05/18 – 02/19	LADOTD H.012474: St. Tammany Guardrail Design, St. Tammany Parish, LA
	Project Supervisor in Responsible Charge of the overall management of this Local Road Safety Program road safety improvement project. Assisted throughout the entire project process for compliance with the work scope noted in the sponsor's application. Monitored the technical development of the project plans and compliance with AASHTO Roadside Design guidelines. Frank also assisted in the CE&I services provided by DE and assisted in the completion of the Final Estimate compiled for LADOTD's Audit Section.
06/17 – 12/18	LADOTD H.012479: Audubon Avenue and Ardoyne Drive Mini Roundabout, Thibodaux, LA
	Project Supervisor in Responsible Charge for the development of the scoping report and project plans for this road safety
	improvement project. Oversaw compliance with the project scope and provided technical guidance for the geometric design and
	signage and striping requirements for this mini-roundabout. Frank also attended meetings (kick-off, Plan-in-hand, etc.) associated with this LRSP project and reviewed quantity takeoffs for the development of the construction cost estimate.
04/16 – 10/19	LADOTD H.012473: Marconi Drive Shared Use Path, New Orleans, LA
	Project Supervisor in Responsible Charge for the Stage 0 Feasibility Study and design for this pedestrian enhancement, sidewalks & road safety improvements project. His duties included the attendance of site visits, development of the feasibility study, coordination with landscape architects, and review of the engineering plans of the proposed improvements for constructability. The final scope of work for this LRSP project involves the addition of a 3,300-foot-long by 10-foot-wide multiuse path along Marconi Drive from Harrison Avenue to Zachary Taylor Drive. Frank also provided Construction Support by addressing questions that arose during construction.
08/13-10/15	LADOTD H.010701: Livingston Parish Railroad Safety Improvements, Livingston Parish, LA Project Manager/Engineer of Record for this LRSP signing and pavement marking project. Responsible for evaluation of each site and development/design of project plans for required signage and pavement marking. Coordinated with the Canadian National/Illinois Central Railroad throughout this project. Also responsible for construction engineering services. The scope of this project consisted of the design and construction of road safety improvements (signage and striping) in the vicinity of 25 public railroad crossings within the Livingston Parish limits. Design for the proposed improvements met safety regulations as described in the MUTCD.
06/09-03/12	LADOTD SP 737-02-0107: Sidewalk Installation on 13th Street, Kinder, LA Project Manager/Engineer of Record for this Local Road Safety Program sidewalk project. He was responsible for design, budgeting, and scheduling for the addition of 1,800 linear feet of sidewalk along 13th Street leading to Kinder Middle School. The project also included the installation of drainage structures, drain pipes, handicapped ramps, crosswalk striping and driveway removal and replacement.

E: 1 11	distal					
Firm employed by digital engineering						
Name David LeBreton, P.E., PTOE, PTP, RSP ₁		Years of relevant experience with this employer	16			
Title Vice P	resident, Principal	Years of relevant experience with other employer(s)	0			
Degree(s) / Years	s / Specialization	BS / 2007 / Civil Engineering				
Active registration	on number / state / expiration date	· ·	PE. 37176 / LA / Exp. 09.24; PTOE #3333 / LA / Exp. 11.24; Professional Transportation Planner #661 / LA / 03.25; Road Safety Professional1 #314 / LA / 07.25; ATSSA Traffic Control Flagger Supervisor / Exp. 02.27			
Year registered	2012 Discipline	Civil Engineering				
Contract role(s) /	brief description of responsibilities.	Principal in Charge Responsible for Contract Negotiation MPR No. 1, 2, 3	s and Overall Performance; Meets			
Experience dates	s Experience and qualifications releva	nt to the proposed contract				
Intersection and Roundabout Analysis proficient with AASHTO's Guide for the O9/19 – 06/21 LADOTD H.009175: St. Bern		the state, in both rural and urban areas. David completed training sis Update Workshop; RPC/LDOTD Designing Streets for Pedes the Development of Bicycle Facilities, MUTCD, ADA and LADGenard Signing and Striping, St. Bernard Parish, Contract negotiations, scheduling, plan preparation, quality	strian and Bicycles Workshop. He is OTD requirements. LA ity control, and scheduling for this			
	Program, on local roads in St. Be		ed by the Local Road Safety			
pedestrian enhancement, sidewal and contract support for this SRTF compliant handicapped curbed rapedestrian walking lengths. This pas the removal of span wire signal		wntown Intersection, Gretna, LA contract negotiations, scheduling, plan preparation, qualitalks, signing and pavement marking project. David is curre TPP project involving the replacement of existing sidewalk ramp, along with bulb outs at some the intersections to in project also includes the reconstruction of traffic signal syals and replacement with mast arms. A pedestrian traffic sheeded to stripe the crossings of a state route and a pede	ently providing scoping, technical with new sidewalks and ADA approve parking and decrease ystems at two intersections, as well study was conducted to investigate			
09/17 – 02/22	Project Manager responsible for Stage 0 Feasibility Study and de	et-Read Boulevard Pedestrian Intersection Enhancement contract negotiations, scheduling, plan preparation, qualisign of this Safe Route to Public Places pedestrian enhance pedestrians who walk or ride bikes in the City of New Orlessupport for this project.	ity control, and scheduling for cement & sidewalks project that			

11/17 – 08/22	LADOTD H.009308: New Orleans DPW SRTS Sidewalk Project, New Orleans, LA Engineer of Record for this pedestrian enhancement, sidewalk, signing and pavement marking, and road safety project. Responsible for the overall project management, QA/QC, budgeting, and scheduling for this contract. The scope of this project consists of the development of a feasibility study and engineering plans and non-standard specifications for the installation of 5' concrete sidewalks, 10' wide multi-use paths, road diet bike lanes, HAWK Pedestrian Hybrid Beacon, solar powered school zone flashing beacon, ADA compliant curb ramps and pedestrian crosswalks, and pedestrian countdown signal heads with accessible pedestrian pushbuttons. During construction, the LPA requested a change to the striping along a roadway, Bienville Street, in this project. David provided Construction Support services by managing the development of the change order plans necessary for the implementation of the revised striping.
09/17 – 12/21	LADOTD H.013082: Bootlegger Road Sidewalks, St. Tammany Parish, LA Project Manager for this sidewalk project for a Stage 0 Feasibility Study, project design, budgeting, and cost estimating for this contract involving alternatives of a 6' wide sidewalk on the north side of Bootlegger Road or a 10' wide shared use path on the south side of the road. This sidewalk will safely connect neighborhoods to the existing park and school and is part of a phasing plan that will ultimately connect LA1077 to Ochsner Boulevard. Ultimately the north sidewalk was chosen as the feasibility study determined the south option not constructible within this SRTPP project budget. David also provided Construction Support to LDOTD's CE&I consultant when obstructions were discovered during the installation of the sidewalk.
06/17-03/19	LADOTD H.012236: North Kenner Pedestrian Improvements, Kenner, LA Engineer of Record/Project Manager for this pedestrian enhancement and sidewalk project. He was responsible for overall project management, QAQC, budgeting, and scheduling for this contract involving the addition of 5' wide sidewalks along Loyola Drive and Vintage Drive to connect the existing Kenner City Park and the proposed future Kenner Discovery School Site. This project is the first phase of a plan to provide continuous sidewalks throughout this area in Kenner.
03/17-11/18	LADOTD H.012474: St. Tammany Guardrail Design, St. Tammany Parish, LA Engineer of Record/Project Manager for this Local Road Safety Program road safety improvement project. The feasibility study, design of the guardrail improvements, quantity takeoffs, plan preparation, development of the QA/QC and constructability and biddability forms were performed under David's direct supervision. The goal of this LRSP Project was to provide safe roadside conditions for the public in an effort to protect errant vehicles from striking roadside obstacles by removing non-compliant guardrails and dangerous guardrail end treatments at various bridge locations and replace with the newest LADOTD Standard guardrail and end treatments conforming to the requirements outlined in AASHTO's Manual for Assessing Safety Hardware (MASH).
06/16 – 10/18	LADOTD H.012479: Audubon Avenue and Ardoyne Drive Mini Roundabout, Thibodaux, LA Engineer of Record/Project Manager for this Local Road Safety Program road safety improvement project. The feasibility study, design of the improvements (sidewalks, ADA accessible curb ramps, cross walks, and signage and striping, etc.), geometric layout, quantity takeoffs, plan preparation, development of technical specifications (TS), development of the QA/QC and constructability and biddability forms were performed under David's direct supervision. The scope of this LRSP project involved the installation of a new mini-roundabout at the intersection of Audubon Avenue and Ardoyne Drive.

Firm employed by Jegital					
, , ,	engineeri	ng			
	Krouse, P.E.		Years of relevant experience with this employer	3	
	Project Manager		Years of relevant experience with other employer(s)	43	
Degree(s) / Years /	'Specialization		BS / 1977 / Civil Engineering		
Active registration number / state / expiration date			PE.0019391 / LA / Exp. 09/2023		
Year registered	1981	Discipline	Civil Engineering		
Contract role(s) / b	orief description of res	ponsibilities.	QAQC Manager Responsible for Quality Assurance and 0 Meets MRP No. 3	Quality Control for the IDIQ;	
Experience dates	Experience and qu	alifications releva	nt to the proposed contract		
experience spans a career working for Design for the Louisiana Department that required the coordination of 20 deprofessional engineering consultant in public agencies. Alan's experience incompanies to the coordination of 20 deprofessional engineering consultant in public agencies.		career working fisiana Departmer oordination of 20 eering consultant an's experience i	ger responsible for management of complex infrastructure project both the public sector and private consulting companies. As at of Transportation and Development (LADOTD), Alan managed design consultants in major metropolitan areas. Following his industry where he continued designing and managing transponcludes Stage 0 Feasibility Studies, Safety Studies, design of safety improvement design. Alan currently serves on the Louisiana	s a Coordinating Squad Leader in Road ed projects in excess of \$100 million tenure at LADOTD, Alan entered the ortation projects for LADOTD and other afety improvements, Environmental	
04/23 - Ongoing	Quality Assurance improvements alo	e <i>Manager</i> cond ong eight local DOTD. Alan att	I Striping & Signing (Bossier), Bossier Parish, LA ducting design plan reviews for this signing and striping proadways in Bossier Parish as outlined in the sponsor's appended the kickoff meeting and will provide technical revi	pplication and the scoping report	
12/22 LADOTD H.013083: Iberia Parish Jefferson Island Sidewalks, New Iberia, L Quality Assurance Manager conducting design plan reviews for this sidewalk of the addition of 1,470 linear feet of 5-foot-wide sidewalks for students to access Elementary School. ADA-compliant ramps will be installed in front of the school sidewalk will also require the enclosure of two (2) roadside drainage ditches we pipe end treatments.			ducting design plan reviews for this sidewalk enhancemer of 5-foot-wide sidewalks for students to access Westgate ant ramps will be installed in front of the schools. The inst	High School and Sugarland tallation of this LRSP funded	
Quality Assurance Manager condupavement marking project involving handicapped curbed ramp, along walking lengths. This SRTP project removal of span wire signals and a		e Manager cond ig project involved ramp, along This SRTP proje wire signals and as warrants need	wntown Intersection, Gretna, LA ducting design plan reviews for this pedestrian enhancement of the replacement of existing sidewalk with new sideward with bulb outs at some the intersections to improve particles also includes the reconstruction of traffic signal system replacement with mast arms. A pedestrian traffic study with the ded to stripe the crossings of a state route and a pedestrian traffic study with the crossings of a state route and a pedestrian traffic study with the crossings of a state route and a pedestrian traffic study with the crossings of a state route and a pedestrian traffic study with the crossings of a state route and a pedestrian traffic study with the crossings of a state route and a pedestrian traffic study with the crossings of a state route and a pedestrian traffic study with the crossings of a state route and a pedestrian traffic study with the crossings of a state route and a pedestrian traffic study with the crossings of a state route and a pedestrian traffic study with the crossings of a state route and a pedestrian traffic study with the crossings of a state route and a pedestrian traffic study with the crossings of a state route and a pedestrian traffic study with the crossings of a state route and a pedestrian traffic study with the crossings of a state route and a pedestrian traffic study with the crossing state and the	alks and ADA compliant rking and decrease pedestrian is at two intersections, as well as the was conducted to investigate the	

11/18 – 03/20	LADOTD H.013322.1: LA 3040 Corridor Improvements Study, Houma, LA
	Project Manager for this road safety project. Responsible for contract negotiations, QA/QC and report documents which
	included traffic, environmental and alternate development for this Study to identify safety and/or operational issues along 2.5
	miles of Martin Luther King Boulevard (LA 3040) in Houma in order to evaluate reasonable alternatives to address any
	deficiencies discovered and develop low-cost safety improvements.
03/16 – 09/16	LADOTD H.012295: Feasibility Study for LA 182 Sidewalk and Handicap Ramp Improvements, New Iberia, LA
	Project Manager for this pedestrian enhancement and sidewalk project. Responsible for coordination of pedestrian counts,
	field observations, preparation of Stage 0 Study including development of alternates necessary to evaluate the feasibility of
	the rehabilitation and construction of approximately 1.8 miles of continuous sidewalks and handicap curb ramps.
10/15 – 09/17	LADOTD H.011799: Spartan Drive Shared-Use Path, Slidell, LA
	Project Manager for this pedestrian enhancement and road safety project. Responsible for project development, load rating,
	coordination with LPA and LADOTD, and management of design for a shared-use path to be used by pedestrians and
	bicycles traveling between Salem High School and Fritchie Park, including two large drainage structures and a conspan
	bridge. This TAP funded project was designed in accordance with LADOTD specifications.
06/15 – 04/19	LADOTD H.0112243.1: I-49 at US 190 and LA 31 Feasibility and Planning Study and Tier Analysis, Opelousas, LA
	Project Manager for this road safety project. Responsible for scope development, contract negotiations and QA/QC for a
	feasibility and planning study to evaluate alternatives to improve traffic operations and safety along several abnormal
	sections of the project at the I-49 interchanges with US 190 and LA 31. High level alternatives were evaluated, incorporating
	considerations for required ROW, environmental and social impact, and project cost.
06/14-12/19	LADOTD H.010204.5: US 425 Roundabout Design, Retainer Contract for Highway Safety, Rayville, LA
	Project Manager for this signing and pavement marking and road safety project. Responsible for contractual obligations,
	quality assurance of design submittals, construction phasing, quantity calculations, cost estimates, and geometric reviews for
	the design of a new six-leg, multi-lane roundabout at the intersection of US 425 and Grimshaw Street and Christian Drive
10/10 10/11	including the relocation of an existing frontage road, truck access turnout and stormwater systems design.
12/13 – 12/14	Highland-Burbank Connector Design-Study, City of Baton Rouge/Parish of East Baton Rouge, LA
	Project Manager for this road design project that included sidewalk and road safety elements. Responsible for contract and
	fee negotiations, preparing all correspondence to client, conducting project meetings and monitoring the budget and
	schedule of this design study, including the preparation of preliminary (30%) design plans as necessary to identify two
	alternatives for a new three-lane curb and gutter roadway with sidewalks on both sides, connecting Highland Road and
0//42 07/44	Burbank Drive, including a new bridge crossing at Bayou Fountain.
06/13 – 07/14	US 61 Improvements Stage 0 Study (LA 50 to Jefferson Parish Line), NORPC, St. Charles Parish, LA
	Project Manager for this road safety project. Responsible for reviewing line and grade and environmental and budgetary
	checklists, as well as quality assurance of Stage 0 document to evaluate two conceptual alternatives along the corridor:
	capacity improvements to the existing intersection such as widening, turning lanes, and traffic signal timing; and safety
	improvements such as access management and complete streets, medians divided with J-turns, and special consideration of
	heavy truck movements due to land use. Alan also assisted in drainage, geometric, typical section design, and calculated
	project quantities.

Firm employed by digital engineering		digital		
Name	Stephanie	B. Turner, P.E.	Years of relevant experience with this employer	2
Title Senior Project Manager			Years of relevant experience with other employer(s)	11
Degree(pecialization	BS / 2010 / Civil Engineering	
Active registration number / state / expiration date			PE.0039490 / LA / Exp. 09.2023; ATSSA Traffic Control Flago Technician / Traffic Control Supervisor / Exp. 5.2026; ATSSA Traffic Control Zones for Pedestrian Accessibility; ATSSA LTA Departures; LTAP Roads Scholar #2: Maintenance of Asphalt	2011 Grant Designing Temporary AP Combating Rural Roadway
Year reg		2015 Discipline	Civil Engineering	
Contrac	t role(s) / brie	ef description of responsibilities.	Project Engineer responsible for development of project for plan development, quantity takeoffs, cost estimating, tech construction support	
Experier	nce dates	Experience and qualifications releva	ant to the proposed contract	
		three years before transitioning to t Road Design Manual, LADOTD Min	Agencies. Her career began in the Road Design Section at LADO- he private sector. Her experience is fortified by her knowledge of imum Design Guidelines, LADOTD Traffic Engineering Manual, N s, AASHTO Green Book, AASHTO Roadside Design Guide, as w	f resources such as the LADOTD MUTCD, Louisiana Standard
	D4/23 – Present LADOTD H.015010: Local Road Striping & Signing (Bossier), Bossier Parish, LA Project Manager responsible for scoping, preparation of a fee estimate, scheduling and stakeholder coordination for this project involving design of signing and striping plans for over 50 miles of roadway, including eight (8) routes including approximately 119 curves. Stephanie created forms in ArcGIS Field Maps for use during the field inventory site visits, which allowed the team to locate more accurately the signing and striping along these routes for more efficient and accurate data collection. She also created forms for ball banking for each curve to make this process more efficient as well.			
	- Present	Project Manager responsible for scoping of this pedestrian enhancement, sidewalk and shared use path project. She performed site visits, prepared a fee estimate and schedule to complete the design work. The traffic study and the survey tasks are currently underway. Once these tasks are completed, Stephanie will coordinate with the City and LADOTD to determine certain design parameters based on the findings from the survey and the traffic study. This project will require subsurface drainage and possibly a retaining wall.		
08/22 -	LADOTD H.013716: US 167: Camellia Blvd-Churchill Dr (LAF), Lafayette Parish, LA Project Manager responsible for defining the scope of the project based on information provided in the Feasibility Study provided by LADOTD for this for this pedestrian enhancement, sidewalks, signing and pavement marking project. Stephal prepared a fee estimate and schedule, coordinated with traffic and survey subconsultants. Upon resolving an existing right			ement marking project. Stephanie

	of-way issue, sidewalk locations will be determined and non-compliance with the Complete Streets Policy will be resolved
	through a Design Exception. She will also assist in the development of the plans, budgeting and scheduling for this project.
02/22 - Present	LADOTD H.013094: Broad St. – Read Blvd. Ped Improvements, Orleans Parish, LA
	Project Manager responsible for scoping, fee estimate, and schedule for this pedestrian enhancement and sidewalk project.
	After the submittal of 95% Final Plans, a Stakeholders' meeting was held, resulting in scope expanded and supplemented.
	The portion of Broad St. for this project was removed from a Pavement Preservation project and moved into the scope of this
	project. This along with revisions of TSI's to the newest format, and other tasks to complete Final Plans were included in this
	supplement. Mrs. Turner is currently working on finalizing this scope with the LADOTD Project Manager for this additional
	work.
08/21 - Present	LADOTD H.011196: Lake Charles SRTS Proj. – Barbe Elem., Calcasieu Parish, LA
	Project Manager for the development of plans for this sidewalk enhancement project. The project involves new and
	reconstructed sidewalks along five (5) streets surrounding Barbe Elementary School and included 300 feet of subsurface
	drainage design and a sheet pile wall required in order to provide safe pedestrian access. Stephanie tracked the budget and
00/04 D	schedule for this SRTS project, which also required development of curb ramp geometry as well as their locations.
08/21 - Present	LADOTD H.013083: Jefferson Island Sidewalks, Iberia Parish, LA
	Project Manager for the development of plans, budgeting and scheduling for this pedestrian enhancement, sidewalks, signing
	and pavement marking project. Stephanie also performed review of design for 800 feet of subsurface drainage design for this LSRP project involving the addition of 1,470 linear feet of 5-foot-wide sidewalks for students to access Westgate High
	School and Sugarland Elementary School. Design includes drainage updates due to existing issues near one of the school's
	parking lots, main driveway updates, and the addition of a curb ramp near the end of the project site, and installation of
	ADA-compliant ramps in front of the schools.
08/21 – 07/22	LADOTD H.013789: Curve Signing and Striping (Evangeline), Evangeline Parish, LA
00/21 0//22	Project Manager / Project Engineer responsible for design of the signing and striping for 17 sites throughout Evangeline
	Parish. Stephanie performed a field inventory of the signing and striping and ball banking for 17 curves. She calculated
	location for signing and striping in curves and at intersections, reviewed and approved quantities, engineer's opinion of
	probable cost, and Design Report. Stephanie worked with the LADOTD Project Manager in order to perfect this set of plans
	so it could be used as the template for future Signing and Striping Safety Design IDIQ Projects.
08/21 – 05/22	LADOTD H.013772: Signing & Striping (Acadia), Acadia Parish, LA
	Project Manager / Project Engineer responsible for design of the signing and striping for 19 sites throughout Acadia Parish.
	Stephanie was responsible for calculation of location for signing and striping in curves and at intersections. She reviewed,
	and approved quantities, engineer's opinion of probable cost, and Design Report. This project included field inventory of
	signing and striping for almost 30 miles including twenty-two (22) curves and six (6) routes as well as ball banking for every
	curve located within the project limits.

Firm employed by	_ digital		
, ,	digital engineering		
Name Taylor Marino, P.E., PTOE, RSP ₁		Years of relevant experience with this employer	7
Title Project E		Years of relevant experience with other employer(s)	0
Degree(s) / Years /	ı	BS / 2015 / Civil Engineering	
Active registration r	number / state / expiration date	PE.44447 / LA / Exp. 09.24; PTOE #5026 / LA / Exp. 04.24; LA / Exp. 03.25; ATSSA Traffic Control Flagger / Exp. 05.26; LADOTD Traffic Engineering Analysis Process and Report M	; Supervisor / Exp. 05/26;
Year registered	2020 Discipline	Civil Engineering	
Contract role(s) / br	ief description of responsibilities.	Project Engineer development of project feasibility report development, quantity takeoffs, cost estimating, technica support.	
Experience dates	Experience and qualifications relevan	t to the proposed contract	
	includes scoping, cost estimation and and/or construction engineering and Public Places (SRTPPP), and Local Roa AASHTO, MUTCD and LADOTD requ		t engineering for studies, design, tes to School (SRTS), Safe Routes to
07/22 – Ongoing	LADOTD H.013716: US167-Camellia Blvd-Churchill Drive, Lafayette, LA Project Engineer for this pedestrian enhancement, sidewalks, signing and pavement marking project. Taylor is responsible for project design, budgeting, and scheduling for this contract. He developed project concepts, quantity take-offs, cost estimating, and provided client/LPA coordination for the construction of sidewalks and ADA compliant handicapped curbed ramps, crosswalks, pedestrian signals and audible push buttons. A pedestrian traffic study was conducted as part of this safety design project in order to investigate the marked crosswalks warrants needed to stripe the crossings of a state route.		
08/21 –		Jefferson Island Sidewalks, New Iberia, LA	
Ongoing	and scheduling for this contract. For coordination for this LSRP project Westgate High School and Sugarl installation of this sidewalk will als inlets, manholes, and pipe end tree.		estimating, and provided client/LPA esidewalks for students to access stalled in front of the schools. The ches with storm drain pipe, drop
05/21 –		les SRTS Project-Barbe Elem Calcasieu, Lake Charles,	
Ongoing	streets surrounding Barbe Elemen contract. He developed project co	enhancement project. The project involves new and reco tary School. Taylor is responsible for project design, bud encepts, quantity take-offs, cost estimating, and provided irs along stretches of existing sidewalk as well as new sic	dgeting, and scheduling for this dient/LPA coordination for this

	along Penn St., Hazel St., Cypress St., and W. 18 th . St. This project encountered a major existing grade difference from back of curb to ROW line that resulted in a geotechnical boring to be necessary to design a sheet pile retaining wall to connect
	the proposed sidewalk to an existing vehicular bridge.
11/18 –	LADOTD H.013090: Gretna Downtown Intersection, Gretna, LA
Ongoing	Project Engineer this pedestrian enhancement, sidewalks, signing and pavement marking project. Taylor serves as the Project Engineer responsible for project design, budgeting, and scheduling for this project. He developed project concepts, quantity take-offs, cost estimating, and provided client/LPA coordination for this SRTPP project involving the replacement of existing sidewalk with new sidewalks and ADA compliant handicapped curbed ramp, along with bulb outs at some the intersections to improve parking and decrease pedestrian walking lengths. This project also includes the reconstruction of traffic signal systems at two intersections, as well as the removal of span wire signals and replacement with mast arms. A pedestrian traffic study was conducted to investigate the marked crosswalks warrants needed to stripe the crossings of a state route and a pedestrian signal and audible push buttons are also proposed.
11/17 –	LADOTD H.009308: New Orleans DPW SRTS Sidewalk Project, New Orleans, LA
Ongoing	Project Engineer for this pedestrian enhancement, sidewalk, signing, and pavement marking, and road safety improvement project. He was responsible for assisting with the feasibility report, design, cost estimation, and scheduling for this contract involving the development of a feasibility study and engineering plans and non-standard specifications for the installation of 5' concrete sidewalks, 10' wide multi-use paths, road diet bike lanes, HAWK Pedestrian Hybrid Beacon, solar powered school zone flashing beacon, ADA compliant curb ramps and pedestrian crosswalks, and pedestrian countdown signal heads with accessible pedestrian pushbuttons.
09/17 – 11/19	LADOTD H.013082: Gretna Sidewalks and Safety, Gretna, LA Project Engineer for project design, budgeting, and scheduling for this contract involving the replacement of existing sidewalk with new sidewalks and ADA compliant handicapped curbed ramps on 4th St. (from Huey P. Long Ave. to Dolhonde) and Huey P. Long Ave. (from 4th St. to 5th St.). This SRTTP project will also include bulb outs at some the intersections to improve parking and decrease pedestrian walking lengths. All work will be in accordance with AASHTO, MUTCD, ADA, and LADOTD requirements.
09/17 – 12/21	LADOTD H.013082: Bootlegger Road Sidewalks, St. Tammany Parish, LA Project Engineer for Stage 0 Feasibility Study, project design, cost estimating, and scheduling for this contract involving alternatives of a 6' wide sidewalk on the north side of Bootlegger Road or a 10' wide shared use path on the south side of the road. This sidewalk will connect neighborhoods to the existing park and school and is part of a phasing plan that will ultimately connect LA1077 to Ochsner Boulevard. Ultimately the north sidewalk was chosen as the feasibility study determined the south option not constructible within the project budget. The feasibility study phase is complete, and design is in the final design plan stages. During construction of this project, he also assisted LDOTD's CE&I consultant on addressing obstructions that were uncovered during the excavation for the path installation.
03/17 – 04/17	LADOTD H.012479: Audubon Avenue and Ardoyne Drive Mini Roundabout, Thibodaux, LA Engineer Intern for this road safety improvement project involving feasibility study, design of the improvements, geometric layout, cost estimating, plan preparation, development of technical specifications (TS), development of constructability and biddability forms.

Firm employed by	digital engineerin	ng		
Name Michael	Flynn, P.E.		Years of relevant experience with this employer	5
Title Project	Engineer		Years of relevant experience with other employer(s)	1
Degree(s) / Years /	Specialization		BS / 2016 / Civil Engineering	
Active registration	number / state / expir	ation date	PE.0044902 / LA / Exp. 03/24 LADOTD Traffic Engineering Analysis Process and Report Module 1,2,3	
Year registered	2020	Discipline	Civil Engineering	
	rief description of resp		Project Engineer responsible development of project feat development, quantity takeoffs, cost estimating, technical support	
Experience dates	Experience and qua	alifications releva	nt to the proposed contract	
	improve infrastructu inspections, comple roadway rehabilitati	ure in South Louis eted field tests, m on or new roadw		at LADOTD where he performed
8/21 – 5/23	LADOTD H.013772: Signing & Striping (Acadia), Acadia Parish, LA Project Engineer responsible for the design and development of the final plans and construction cost estimate for the signing and striping along six local roadways and fifteen horizontal curves in Acadia Parish, as outlined in the sponsor's application and the scoping report developed by LADOTD. Michael conducted site visits to the local roads included in the project to complete site assessments and to perform ball-bank testing on roadway curves. The results of the ball-bank testing were used to determine the appropriate horizontal alignment warning signage and advisory speeds for roadway curves included in this LRSP project.			
04/23 – Ongoing	Project Engineer in and striping plans application and the project in order to developed by me routes included in	responsible for , "low cost" sat ne scoping report of create an inverse of DE. At the project. The	Striping & Signing (Bossier), Bossier Parish, LA the design and development of the final plans and constructed improvements along eight local roadways in Bossier I out developed by LADOTD. Michael conducted site visits intory of all existing signage and striping on the included additionally, he completed ball-bank testing for all roadway de results of the ball-bank testing will be used to determine eeds in the roadway curves for this LRSP Project.	Parish as outlined in the sponsor's to the local roads included in the roadways using a GIS system ay curves located along the local

8/21 – 07/22	LADOTD H.013789: Curve Signing and Striping (Evangeline), Evangeline Parish, LA Project Engineer responsible for the design and development of the final plans and construction cost estimate for signing and striping for 17 sites throughout Evangeline Parish. Michael conducted site visits to the local roads included in the project to complete site assessments and to perform ball-bank testing. He attended meetings with LADOTD staff for development of plan requirements for future signage and striping plans developed for these Safety Program projects. From these meetings, it was agreed that the plans developed for this LRSP project would be utilized as a template for future signing and striping plan requirements developed for the Safety Program projects.
09/18 – 08/22	LADOTD H.009308: New Orleans DPW SRTS Sidewalk Project, New Orleans, LA Project Engineer for this pedestrian enhancement, sidewalk, signing and pavement marking, and road safety project. He is responsible for site visits to determine where existing sidewalks and handicap ramps in the project area are suitable for ADA standards, and where sidewalks and handicap ramps must be replaced or added to comply with ADA standards. During the design phase, duties include the development of engineering plans and typical sections for or the installation of 5' concrete sidewalks, 10' wide multi-use paths, road diet bike lanes, HAWK Pedestrian Hybrid Beacon, solar powered school zone flashing beacon, ADA compliant curb ramps and pedestrian crosswalks, and pedestrian countdown signal heads with accessible pedestrian pushbuttons. During construction, the LPA requested a change to the striping along a roadway, Bienville Street, in this project. Michael provided Construction Support services by developing of the change order plans necessary for the implementation of the revised striping.
09/17 – Ongoing	LADOTD H.013094: Broad Street-Read Boulevard Pedestrian Intersection Enhancements, New Orleans, LA Project Engineer Stage 0 Feasibility Study and is currently in design for this Safe Route to Public Places funded pedestrian enhancement and sidewalk project. During construction, the LPA requested a change to the striping along a roadway, Bienville Street, in this project. Michael assisted in the development and approval of the change order plans for this revision.
09/19 – 01/21	LADOTD H.009175: St. Bernard Signing and Striping, St. Bernard Parish, LA Project Engineer for this signing and pavement marking project to implement low-cost safety improvements, funded by the Local Road Safety Program, on local roads in St. Bernard Parish. He is responsible for working with the LADOTD and St. Bernard Parish to develop a scoping report, quantity takeoffs, and cost estimating for the project. During the scoping and design phase, he utilized the CRASH3 database to analyze crash data to determine which roads had traffic safety issues that could best be alleviated by low-cost safety improvements (signing, striping, Rapid Flashing Beacons). He also had to work with St. Bernard to install bikeway signage and striping that on local roads that qualified for federal funding.
09/19 – 02/21	LADOTD H.011949: RWD Signing Plaquemines, Belle Chasse, LA Project Engineer for this signing and pavement marking project to implement low-cost safety improvements, funded by the Local Road Safety Program, on local roads in Plaquemines Parish. He is responsible for working with the LADOTD and Plaquemines Parish to develop a scoping report, cost takeoffs, and cost estimating for the project. During the scoping and design phase, he utilized the CRASH3 database to analyze crash data to determine which roads had traffic safety issues that could best be alleviated by low-cost safety improvements (signing, striping, Rapid Flashing Beacons).

Firm employed by	digital			
Name Michael (ia	Years of relevant experience with this employer	7
Title CAD Technician			Years of relevant experience with other employer(s)	16
Degree(s) / Years /			AS/2003/Drafting and Design Technology	10
0 (7)	number / state / ex	xniration date	NA	
Year registered	NA	Discipline	NA NA	
	orief description of i		CAD Support / Responsible for Drafting Support Services	S
Experience dates	•		ant to the proposed contract	
	flood protection, u LADOTD/LPA Proje Programs (LRSP) t	utilities, and strucects through the S hroughout the sta	xperience in preparing plans and specifications for projects rai tural projects throughout coastal Louisiana. Mickey has provio Safe Routes to School (SRTS), Safe Routes to Public Places (SRT ate, in both rural and urban areas. Mickey is proficient with Au evit Structural (3D Modeling) and Sketchup.	ded design support for 28 「PPP), and Local Road Safety
11/19 – 12/21	LADOTD H.013082: Bootlegger Road Shared Use Path, St. Tammany Parish, LA CAD Technician for Stage 0 Feasibility Study and project design for this contract involving alternatives of a 6' wide sidewalk on the north side of Bootlegger Road or a 10' wide shared use path on the south side of the road. This sidewalk will safely connect neighborhoods to the existing park and school and is part of a phasing plan that will ultimately connect LA1077 to Ochsner Boulevard. Ultimately the north sidewalk was chosen as the feasibility study determined the south option not constructible within the project budget. The feasibility study phase is complete, and design is in the final design plan stages. He is responsible for drafting all plan sheets including the typical sections, design, plan, and profile, detailing and cross sections.			
06/16 – 10/18	LADOTD H.012479: Audubon Avenue and Ardoyne Drive Mini Roundabout, Thibodaux, LA CAD Technician for this road safety improvement project involving feasibility study, design of the improvements, geometric layout, cost estimating, plan preparation, development of technical specifications (TS), development of constructability and biddability forms. The scope of this project involved the installation of a new mini-roundabout at the intersection of Audubon Avenue and Ardoyne Drive.			
12/16 – 10/18	LADOTD H.006524: Gretna Sidewalks and Safety Improvements, Gretna, LA CAD Technician for this pedestrian enhancement, sidewalk, and road safety improvement project to design to repair the existing pedestrian sidewalks and crosswalks in the vicinity of St. Anthony Elementary School, McDonogh #26 Elementary School, William Hart Elementary School, and Shirley Johnson/Gretna Park Elementary Schools. He was responsible for the plan layout and detailing of sidewalks/handicapped ramps alongside each school.			1cDonogh #26 Elementary
01/19 - ongoing	CAD Technician for St. from Dolhonde	or design of <i>safe</i> e St. thru Huey P.	edestrian Improvements, Gretna, LA ty improvements and repairs to the existing pedestrian sides Long Ave. and along Huey P. Long Ave. from 4th St. thru 5t ralks/handicapped ramps along these routes.	9

Firm employed by	→ digital		
. , ,	engineering	V	
1101110		Years of relevant experience with this employer	9
Title CAD Ted		Years of relevant experience with other employer(s)	13
Degree(s) / Years /	/ Specialization	AS/2002/Drafting and Design Technology	
Active registration	number / state / expiration date	NA	
Year registered	NA Discipline	NA	
Contract role(s) / l	brief description of responsibilities	CAD Support / Responsible for Drafting Support Services	5
Experience dates	Experience and qualifications rel	evant to the proposed contract	
11/10 12/21	projects. He is FAA certified to fly preliminary visual assessments o Routes to School (SRTS), Safe Rou both rural and urban areas.	experience in CADD design and drafting for transportation, coast drones and routinely takes video footage of project conditions for projects. Donnie has provided design support for 33 LADOTD/L lites to Public Places (SRTPPP), and Local Road Safety Programs (to provide existing and PA Projects through the Safe
LADOTD H.013082: Bootlegger Road Shared Use Path, St. Tammany Parish, LA CAD Technician for this sidewalk project with drainage involving the design of a 4,660' long by 6' wide ADA-complian concrete sidewalk that will allow pedestrians to walk to the nearby school and Coquille Sports and Recreation Center. The responsible for drafting all plan sheets including the typical sections, design, plan and profile, detailing and cross sections. LADOTD H.012479: Audubon Avenue and Ardoyne Drive Mini Roundabout, Thibodaux, LA CAD Technician for the design, plan organization, and coordination for this project. He is responsible for drafting all plans sheets including the typical sections, design, plan and profile, detailing, and cross sections.			and Recreation Center. He is detailing and cross sections.
01/16 –09/17	LADOTD H.006567: Pedestrian CAD Technician for this pedestr project involved pedestrian safe Orleans through the installation and installation of ADA complian	Crosswalk Enhancements Phase I, New Orleans, LA an enhancement, signing and pavement marking, and road safety enhancement of 44 intersections within the Central Business of LED countdown pedestrian signal heads, installation of road at handicap sidewalks and curb ramps. He was responsible for contractions are supported to the contraction of the contract	District of downtown New way striping for crosswalks,
09/17 – 01/20	CAD Technician for pedestrian e included design, plan organizati	Crosswalk Enhancements Phase II, New Orleans, LA inhancement, signing and pavement marking, and road safety in and coordination for this pedestrian signal head implementable including the design, traffic signage, and all detailing.	
12/16-10/18	CAD Technician for design to pr	nmany Parish Signing and Striping, St. Tammany Parish, LA ovide new double yellow striping and raised reflectorized pave ed plaques, and directional advisory signage at all curve locatio	

Firm en	nployed by	/ NCODIC	OTADLAD	Λ.		
1 11111 011	, ,	IUNIL	& TABLAD	A		
Name		ley S. Holleman, P.L.S., P.E.		Years of relevant experience with this employer	2	
Title	Senior V Measure	P Survey/Advanced ments		Years of relevant experience with other employer(s)	14.5	
Degree	e(s) / Years	/ Specialization		BS / 2009 / Civil Engineering		
Active r	registration	n number / state / ex	piration date	PLS.5082 / LA / Exp. 09/2024 PE.47165 / LA / Exp. 03/202	25	
Year reg	gistered	2012	Discipline	Land Surveying		
Contrac	ct role(s) / l	brief description of re	esponsibilities.	Surveyor-in-Charge; Meets MRP No. 4		
Experie dates	ence	Experience and qu	alifications relev	vant to the proposed contract		
		Brad Holleman is a licensed professional land surveyor and professional engineer with a wide range of experience in various types of surveys, including existing drainage map development, property boundary surveys, right of way mapping, construction stakeout and topographic surveys. He also has extensive experience in mobile mapping with terrestrial mobile LiDAR and aerial mobile LiDAR with both manned helicopters and unmanned aerial vehicles (drones). He is a graduate of Louisiana State University with a Bachelor of Scient degree in civil engineering and a minor in land surveying. Brad was the 2020-2021 president of the Louisiana Society of Professional Surveyors (LSPS), and has served as the LSPS Vice President, Treasurer, and Chairman of the Baton Rouge District.			apping, construction stakeout and iDAR and aerial mobile LiDAR with te University with a Bachelor of Science Louisiana Society of Professional	
01/21-1	12/21	LA 327 Spur: Staring Lane Extension Route LA 327, East Baton Rouge Parish, LA Surveyor-in-Charge providing topographic survey for this project in East Baton Rouge Parish, between the intersections of La 42 (Burbank Dr.) and Staring Ln. and La 327 (Gardere Ln.) and La 30. A complete Topographic survey including all utilitie with depths and all drainage was required, along with finish floor elevations of all buildings that fall within the survey limits.			graphic survey including all utilities	
01/21-1	12/22	Calcasieu River Bridge (HBI) - Calcasieu Parish, LA Surveyor-in-Charge for this project providing topographic surveying services. This project is in a high-traffic industrial area along I-210 and is approximately 7 miles long. Forte and Tablada completed laser scanning services for much of the corridor as a means of obtaining topographic data without endangering surveyors.				
09/21 -	-			or Professional Surveying Services – Statewide with N	Najority of Work in Districts 03 and	
Ongoin	ng	07 Surveyor-in-Charge performing property surveys, establishing existing right-of-way, right-of-way maps and title take-offs for LA DOTD.				
06/21 -	-	H.014219, H.014222, H.014231, H.0142636, H.014228 – Rural Bridge Replacement Initiative Phase II; 5 State Project				
Ongoin	ng	Numbers (20 Structures) in Districts 04 and 05				
	Surveyor-in-Charge providing topographic surveying services and right-of-way mapping services of 20 bridges in					
04 /04	02/02			y surveys and establishing existing right-of-way for 5 sta		
01/21 -	- 03/22			H.013994, H.013985, H.013954, H.013990 – Rural Br tructures) in Districts 04, 05, 08 and 58	age Replacement Initiative Phase	
				tructures) in Districts 04, 05, 06 and 56 Ographic surveying services and right-of-way mapping	a services of 22 bridges in	
		Louisiana.	F. 3 (13.11.9 top)	sg. ape ca byg co. vices andg. it or way mapping	, ••	

04/04 07/04	
04/21 – 06/21	H.014628 LA 397 Turn Lanes @ Rice Mill – Calcasieu Parish, LA
	Surveyor-in-Charge for this project providing topographic surveying services, in accordance with LA DOTD Location and
	Survey, for the design of turn lanes in Calcasieu Parish.
12/19 – 11/20	H.001344 US 190: LA 437 – US 190 (BUS)
	Surveyor-in-Charge for the property survey and right of way map. This project was for the construction of improvements
	along US 190 from La 437 to US 190 (BUS). The work consisted of conducting field and office analysis to determine the
	existing right of way and produce a set of right of way maps, according to LA DOTD specifications, for acquisition of parcels
	required for construction.
04/17 – 10/19	H.002151 LA 339 and LA 339S Bayou Parc – LA DOTD - South Louisiana Survey Retainer
	Surveyor-in-Charge for the <i>property survey</i> and <i>right of way map</i> . This project was for the construction of a bridge
	replacement and improvements along LA 339. The work consisted of conducting field and office analysis to determine the
	existing right of way and produce a set of right of way maps, according to LA DOTD specifications, for acquisition of parcels
	required for construction.
09/15-01/16	H.011323 Nighthawk / Spanish Trail – LA DOTD - South Louisiana Survey Retainer
	Surveyor-in-Charge for the property survey and right of way map. This project was for the construction of a new railroad
	crossing connecting Nighthawk Road to Spanish Trail. The work consisted of conducting field and office analysis to
	determine the existing right of way and produce a set of right of way maps, according to LA DOTD specifications, for
	acquisition of parcels required for construction.
03/13 - 03/13	Bayou Corne Sink Hole Parcel Maps - LA DOTD -South Louisiana Survey Retainer
	Project Manager for the property survey and right of way map. This project to address the salt dome collapse near Bayou
	Corne. The work consisted of conducting field and office analysis to determine the existing right of way and produce a set of
	right of way maps, according to LA DOTD specifications, for acquisition of parcels required for monitoring the roadway.
03/12 – 11/12	H.0023586 LA 16 at LA 22 Roundabout- Livingston Parish - LA DOTD -South Louisiana Survey Retainer
	Project Manager for the property survey and right of way map. This project was for the construction of a roundabout at the
	intersection of La 22 and La 16. The work consisted of conducting field and office analysis to determine the existing right of
	way and produce a set of right of way maps, according to LA DOTD specifications, for acquisition of parcels required for
	construction.
01/18 – 04/20	H.004100 I-10: LA 415 to Essen Lane
01710 01720	Surveyor-in-Charge for the topographic survey and 3D Mobile laser scanning. This project was for the widening design of
	Interstate 10 from LA 415 to Essen Lane in East Baton Rouge Parish. The work consisted of completing a topographic survey,
	according to the LA DOTD Location and Survey Manual, including all utilities with depths and all drainage required along
	with finished floor elevations of all building that fall within the survey limits.
05/18 – 04/19	H.012591 I-10 Paris Road Lake Pontchartrain
33/10 - 34/17	Surveyor-in-Charge for the topographic survey, 3D Mobile laser scanning and existing drainage map. This project was for
	the design of Interstate 10 improvements of an 8 mile stretch in New Orleans East. The work consisted of completing a
	topographic survey, according to the LA DOTD Location and Survey Manual, including all utilities with depths and all
	drainage required along with finished floor elevations of all building that fall within the survey limits.
	Grainage required along with himshed hoof elevations of an building triat fall within the survey lithits.

Firm employed b	y FORTE	& TABLAD	Λ	
Name Ross A.	Wilson, P.L.S.	LUIADLAD	Years of relevant experience with this employer	11
Title Surveyo			Years of relevant experience with other employer(s)	2
Degree(s) / Years			BS / 2010 / Geomatics	
Active registratio	n number / state / ex	xpiration date	PLS.5148 / LA / Exp. 03/2024	
Year registered	2015	Discipline	Land Surveying	
Contract role(s) /	brief description of r	esponsibilities.	Professional Land Surveyor	
Experience dates	Experience and qu	ualifications relev	vant to the proposed contract	
	surveying experience has managed and de	e. Having experiel one CAD work on lagger, Traffic Col	veyor licensed in the States of Louisiana, Mississippi, Texas, an nce using Civil 3D, Microstation, Inroads, CAD Conform, and T Property Surveys, Topographic Surveys, Right-of-Way Maps, a ntrol Technician, and Traffic Control Supervisor.	rimble Business Center, Mr. Wilson
04/21-06/21	Surveyor responsib	ole for <i>topograp</i>	phic surveying at the intersection of LA 397and Joe Spea	rs Rd. in Calcasieu Parish.
08/19-Ongoing	Project Manager p	providing <i>Topog</i>	e Improvements- Kenner, LA Praphic Survey, Right- of-Way Survey, and Drainage Surv Pd. off ramp, as well as Loyola Avenue and portions of Ve	
06/20-Ongoing	State Projects Nu	mbers (22 Struc	H.013994, H.013985, H.013954, H.013990- Rural Bridg tures) in Districts 04, 05, 08 and 58 og and <i>right-of-way maps</i> of 22 bridges in Louisiana.	ge Replacement Initiative; 7
01/20-10/20	 Surveyor for topographic surveying and right-of-way maps of 22 bridges in Louisiana. H.012588, H.012169, H.012587 I-10: Atch Basin Br-W. Baton Rouge P/L, I-10: Iberville P/L-W End Miss Br, I-10: W End of Br 290-W End of LA 415- West Baton Rouge & Iberville Parishes Project Manager for complete topographic survey, approximately 18.3 miles, from the East end of the Atchafalaya Bridge the West end of the I-10/LA 415 Interchange. 			
11/19-12/20	H.012083- Calcasieu River Bridge Investigation, Calcasieu Parish, LA Surveyor to provide laser scanning services for the I-10/Lake Calcasieu bridge in Lake Charles, LA. Terrestrial scans were done underneath the bridge for 10 spans on the East and West side, on top the deck to capture the superstructure, as wel as from the water below to capture the sub structure. In addition to the terrestrial scans, mobile Lidar was done for future planning.			pture the superstructure, as well
12/19-09/20	H.011970- Bayou Surveyor for the Ba		dges e bridge along with the entire intersection and adjacent r	oads.
11/18-04/19	LA 327 Spur: Star Project Manager fo	i <mark>ng Lane Ext. Ro</mark> or a <i>topographic</i>	oute LA 327-S- East Baton Rouge Parish, LA c survey for this project which is located in East Baton Ro) and Staring Ln. and La 327 (Gardere Ln.) and La 30. A c	ouge Parish, in between the

	including all utilities with depths and all drainage was required, along with finish floor elevations of all buildings that fall within the survey limits.
05/17-10/18	H.004791.5- Belle Chasse Bridge and Tunnel Replacement Hydrographic Survey- Plaquemines Parish, LA Surveyor for comprehensive topographic surveying services for the Belle Chase Bridge and Tunnel Replacement project for LA DOTD. Included in this work was a survey performed utilizing traditional methods, terrestrial laser scanning of roadway surfaces, and multi-beam 3-D hydrographic surveying.
01/18-06/19	H.004100- I-10 (LA 415 to Essen Lane on I-10 and I-12)- East and West Baton Rouge Parishes- LA DOTD Project Manager for topographic survey of the work between LSU lakes and Essen Lane.
02/17-03/18	H.010753.5- US 90 / I-310 Interchange, St. Charles Parish, LA- Surveyor responsible for topographic surveying and 3-D laser scanning at the intersection of US-90 and I-310 in St. Charles Parish.
08/14-Ongoing	H.004273.5 – I-49 Connector – Lafayette Parish, LA – LA DOTD Survey Manager responsible for providing topographic surveying services for the I-49 Connector. The project is in a dense urban area and is approximately 5 miles long. Forte and Tablada, Inc. completed laser scanning services for much of the congested corridor as a means to obtaining topographic data without endangering surveyors.
03/13-07/15	H.004698 – Almonaster Avenue Lift Bridge – Orleans Parish, LA – LA DOTD Survey Manager responsible for performing topographic and property surveys, developing a drainage map, establishing existing right-of-way for the north line of I- 10, Almonaster Avenue, and CSX Railroad property, and establishing elevations to develop a Digital Terrain Model with widths matching the limits of the topographic survey.
10/18-02/19	H.012343 Sunshine Bridge Repair Surveyor responsible for establishing control on and near the Sunshine Bridge to use survey and laser scanning methods to monitor the damage on the bridge. This project included utilizing LiDAR data.
06/19–09/19	H.000303.6- Danziger Bridge Repair, Orleans Parish, LA Surveyor for <i>Topographic and Monitoring survey</i> and laser scanning of Danziger bridge. This survey is necessary due to damage of joints, deck, and girder ends of the fixed spans on both sides of the bridge. This project included utilizing LiDAR data.
01/12-12/20	H.012308- Cook Road Improvements, Livingston Parish, LA Surveyor for Topographic and Right-of-Way surveys for this project that designed improvements to an existing section of two lane roadway and an unimproved area with the construction of a four (4) lane boulevard section from LA Hwy 16 (Pete's Hwy) to LA Hwy 1026 (Juban Road), along with several bridges.
05/17-10/17	H.013052- LA 442 Tangipahoa River Bridge Replacement, Tangipahoa Parish, LA Surveyor to provide topographic surveying for the LA 442 bridge over the Tangipahoa River. The survey included numerous cross-section surveys upstream and downstream of the bridge, as well as the along the bridge fascia.
01/13-03/13	H.009250 – I-10: Highland Road to LA 73 – East Baton Rouge and Ascension Parishes, LA – LA DOTD Survey Manager for the topographic survey of approximately 7.0 miles to widen the interstate.
10/13-10/14	H.002365.5 – LA 63: Bridges near Bluff Creek – East Feliciana Parish, LA – LA DOTD – Provided topographic surveys in preparation for bridge replacements with drainage structures along three portions of the existing highway including utility location and depths. Finished floor elevations of all buildings that fall within the survey limits were determined.

Firm employed by	/ NEODTE	O TADI AD	Λ	
, , ,	Ricard, P.L.S.	& TABLAD	Years of relevant experience with this employer	4
Title Surveyor			Years of relevant experience with this employer Years of relevant experience with other employer(s)	3
Degree(s) / Years			BS / 2014 / Geomatics	3
Ü	n number / state / ex 2019	1	PLS.5205 / LA / Exp. 09/2023	
Year registered		Discipline	Land Surveying Professional Land Surveyor	
	orief description of re		· · · · · · · · · · · · · · · · · · ·	
Experience dates	experience and qu	anneations relev	vant to the proposed contract	
			veyor in the State of Louisiana with 5 years of land surveying experie and Inroads. He has experience with Property Surveys, Topographic	
01/18-6/19	H.004100- I-10 (LA 415 to Essen Lane on I-10 and I-12)- East and West Baton Rouge Parishes- LADOTD Survey technician for topographic survey of the work between LSU lakes and Essen Lane.			
6/20 - Ongoing	H.013979, H.013995, H.013992, H.013994, H.013985, H.013954, H.013990- Rural Bridge Replacement Initiative; 15 State Projects Numbers (47 Structures) in Districts 04, 05, 08 and 58 Surveyor for topographic surveying of 47 bridges in Louisiana.			
4/21 - 6-21	H.014628 LA 397 Turn Lanes @ Rice Mill Surveyor support for this project providing a topographic survey, in accordance with LA DOTD Location and Survey, for the design of turn lanes in Calcasieu Parish.			
05/17-10/18	H.004791.5-Belle Chasse Bridge and Tunnel Replacement Hydrographic Survey- Plaquemines Parish, LA Survey technician for comprehensive topographic surveying services for the Belle Chase Bridge and Tunnel Replacement project for LA DOTD. Included in this work was a survey performed utilizing traditional methods, terrestrial laser scanning of roadway surfaces, and multi-beam 3-D hydrographic surveying.			
08/17-Ongoing	H.004273.5 – I-49 Connector – Lafayette Parish, LA – LA DOTD Survey technician responsible for providing topographic surveying services for the I-49 Connector. The project is in a dense urban area and is approximately 5 miles long. Forte and Tablada, Inc. completed laser scanning services for much of the congested corridor as a means to obtaining topographic data without endangering surveyors.			
11/18 - 04/19	H.011684.5- LA 32	27 Spur: Staring	g Lane Extension – East Baton Rouge Parish	

	CAD Technician for comprehensive topographic surveying services and developing a drainage map for the Staring Lane Extension project for LADOTD. Included in this work was a survey performed utilizing traditional methods and terrestrial laser scanning of roadway surfaces.	
08/19-Ongoing	H.011670-I-10/Loyola Interchange Improvements- Kenner, LA Topo management support for this project providing Topographic Survey, Right-of-Way Survey, and Drainage Survey. The project stretches from the levee in Kenner to the Williams Blvd. off ramp, as well as Loyola Avenue and portions of Veterans Blvd.	
10/18-Ongoing	East Baton Rouge Stormwater Masterplan- East Baton Rouge Parish, LA Surveyor for hydrographic surveying of bayous and creeks located within East Baton Rouge Parish for the EBR Stormwater Masterplan. The work consists of establishing cross-sections and stream bed profiles along their length.	
11/19-04/20	Allen Parish Drainage Survey, Allen Parish, LA Surveyor for survey of drainage structures located in Allen Parish.	
08/19-On going	Amite/Blind River Survey, Livingston Parish, LA Surveyor for hydrographic surveying of the mouth of the Amite and Blind River in Livingston Parish.	
06/19 - Ongoing	Forrest Delatte Road (LA 16 to Juban Road), Livingston Parish, LA- Project Manager responsible for Right-of Way Maps and Services for this roadway improvement project for a connection between LA 16 and LA 1026. The scope of work includes right of way maps and property surveys, title work, abstracts, and appraisal and negotiations.	
10/17-03/20	Nelson Road Extension and Bridge Topographic Survey Surveyor responsible for topographic survey services North of Contraband Bayou for LA DOTD. Included in this work was a survey performed utilizing traditional methods for the Nelson Road Extension across Contraband Bayou to West Sallier Street.	
06/21-Ongoing	Louisiana Watershed Initiative (LWI) Modeling Region 7 Surveyor working with LA DOTD and Dewberry to provide surveying of critical waterway features throughout Region 7 which contains 13 parishes. The three primary components of the survey consist of 1) obtaining records of previous surveys 2) cross section surveys of strategic waterways and 3) surveying culvert and bridge crossings. The purpose of the surveys performed by Forte and Tablada is for regional watershed modeling performed by Dewberry.	

Name Gerald Middleton, P.L.S. Years of relevant experience with this employer 8 Title Surveyor Years of relevant experience with other employer(s) 37 Degree(s) / Years / Specialization Active registration number / state / expiration date PLS.4856 / LA / Exp. 09/2023 Year registered 1999 Discipline Land Surveying			
Title Surveyor Years of relevant experience with other employer(s) 37 Degree(s) / Years / Specialization Active registration number / state / expiration date PLS.4856 / LA / Exp. 09/2023			
Active registration number / state / expiration date PLS.4856 / LA / Exp. 09/2023			
Contract role(s) / brief description of responsibilities. Professional Land Surveyor			
Experience Experience and qualifications relevant to the proposed contract dates			
Jerry Middleton has over forty years of Right-of-Way, property and topographic survey, and title take-off experience for clie LA DOTD, City of Baton Rouge/Parish of East Baton Rouge and surrounding parishes. He has completed many roadway su projects including rural and urban roadways maintaining State and Federal standards. Having experience with a wide range surveying projects, he is knowledgeable in office and field work phases of projects involving Topographic, Boundary and R Surveys utilizing various Robotic Data Collection methods, and CAD Drafting. Prior to becoming a Registered Professional he served as a Party Chief for over 25 years, being in responsible charge of survey services for multiple projects. Over the y Middleton has acquired experience with the layout of project survey control baselines/centerlines for road, levees, sewers, bridge projects including topographic surveys, permit drawings, right-of-way maps, boundary agreements, title surveys, acceptable projects including topographic surveys, permit drawings, right-of-way maps, boundary agreements, title surveys, acceptable projects including topographic surveys, acceptable projects including topographic surveys, permit drawings, right-of-way maps, boundary agreements, title surveys, acceptable projects including topographic surveys, acceptable projects including topographic surveys, acceptable projects included to the projects in	urveying e of land Rights-of-Way Land Surveyor, years, Mr. pipelines and		
	Surveyor for Right-of-Way surveys for this project that designed improvements to an existing section of two lane roadway and an unimproved area with the construction of a four (4) lane boulevard section from LA Hwy 16 (Pete's Hwy) to LA Hwy		
1/20-10/20 H.012588, H.012169, H.012587, I-10: Atch Basin Br-W. Baton Rouge P/L, I-10: Iberville P/L-W End Miss Br, of Br 290-W End of LA 415- West Baton Rouge & Iberville Parishes Survey Manager for complete topographic survey, approximately 18.3 miles, from the East end of the Atchafala the West end of the I-10/LA 415 Interchange.			
06/18-12/19 H.012393- LA 98: Roundabout at Mills St., Lafayette Parish, LA	H.012393- LA 98: Roundabout at Mills St., Lafayette Parish, LA OC Reviewer to provide right of way surveys for this project that requires construction of new roundabout at the intersection		
11/16-01/18 East Baton Rouge Computerized Traffic Signals-Phase VB, East Baton Rouge Parish, LA Surveyor responsible for survey and mapping of eight intersections in Baton Rouge for the construction and instance computerized traffic synchronization equipment and components.	tallation of		
O8/18-11/18 Bear Industries Survey, St. Gabriel, LA Supervising professional for boundary and topographic surveys subdividing approx. 170 acres in Carville, La for Industries including location and establishment of approx. 2,000 feet of Miss. River frontage boundary, levee an of way utilizing conventional and RTK GPS surveying methods.			
09/17-12/19 S.P. No. H.011808.5- Palmetto Co. Canal Bridge- St. Landry Parish, LA			

	QC Reviewer to provide property surveys, title take- offs, and right-of-way map services for the removal and replacement of a timber trestle bridge that spans Bayou Des Glaises, located along La. Hwy. 10 in St. Landry Parish near the town of Palmetto, La.		
8/19-Ongoing	H.011670-I-10/Loyola Interchange Improvements- Kenner, LA QC Reviewer for Topographic Survey, Right- of-Way Survey, and Drainage Survey. The project stretches from the levee in Kenner to the Williams Blvd. off ramp, as well as Loyola Avenue and portions of Veterans Blvd.		
05/17-10/18	H.004791.5- Belle Chasse Bridge and Tunnel Replacement Hydrographic Survey- Plaquemines Parish, LA QC Reviewer for comprehensive topographic surveying services for the Belle Chase Bridge and Tunnel Replacement project for LA DOTD. Included in this work was a survey performed utilizing traditional methods, terrestrial laser scanning of roadway surfaces, and multi-beam 3-D hydrographic surveying.		
01/18-6/19	H.004100- I-10 (LA 415 to Essen Lane on I-10 and I-12)- East and West Baton Rouge Parishes- LA DOTD QC Reviewer for topographic survey of the work between LSU lakes and Essen Lane.		
03/15-09/20	Travis Street and George Mashon Road Off-System Bridge Replacement, Livingston Parish, LA Right-of-Way Surveying for the replacement of George Mashon Road and Travis Street Bridges.		
02/17-03/18	H.010753.5- US 90 / I-310 Interchange, St. Charles Parish, LA QC Reviewer responsible for topographic surveying and 3-D laser scanning at the intersection of US-90 and I-310 in St. Charles Parish.		
08/14-Ongoing	H.004273.5 – I-49 Connector – Lafayette Parish, LA – LA DOTD QC Reviewer responsible for providing topographic surveying services for the I-49 Connector. The project is in a dense urban area and is approximately 5 miles long. Forte and Tablada, Inc. completed laser scanning services for much of the congested corridor as a means to obtaining topographic data without endangering surveyors.		
03/13-07/15	H.004698 – Almonaster Avenue Lift Bridge – Orleans Parish, LA – LA DOTD QC Reviewer responsible for performing topographic and property surveys, developing a drainage map, establishing existing right-of-way for the north line of I- 10, Almonaster Avenue, and CSX Railroad property, and establishing elevations to develop a Digital Terrain Model with widths matching the limits of the topographic survey.		
01/16-05/18	REG Geismar Land Acquisition- Alta, Geismar, LA Supervising professional for boundary and topographic surveys subdividing Tract A-4 in Geismar, La for REG including location and establishment of approx. 1,300' of Miss. River frontage boundary, levee and road right of way utilizing conventional and RTK GPS surveying methods.		
05/17-10/17	LA 442 Tangipahoa River Bridge Replacement, Tangipahoa Parish, LA QC Reviewer to provide topographic surveying for the LA 442 bridge over the Tangipahoa River. The survey included numerous cross-section surveys upstream and downstream of the bridge, as well as the along the bridge fascia.		
10/13-10/14	H.002365.5 – LA 63: Bridges near Bluff Creek – East Feliciana Parish, LA – LA DOTD Provided topographic surveys in preparation for bridge replacements with drainage structures along three portions of the existing highway including utility location and depths. Finished floor elevations of all buildings that fall within the survey limits were determined.		
01/12-12/12	Derrick Road Bridge, Iberville Parish, LA Survey manager responsible for right-of-way maps.		

Firm empl	loyed by FORTE & TABLA	DA	
Name B	rent Campbell	Years of relevant experience with this employer	11
	Advanced Measurements and Modeling echnician	Years of relevant experience with other employer(s)	0
Degree(s)	/ Years / Specialization	BS / 2013 / Construction Management	
Active reg	gistration number / state / expiration date	Certified ATSSA Registered Flagger and Traffic Control Techn	nician
Year regis	tered 2022 Discipline	Advanced Measurements and Modeling	
Contract r	ole(s) / brief description of responsibilities	. AMM Technician	
Experience dates	e Experience and qualifications rel	evant to the proposed contract	
		use of 3-D laser scanning, extraction, and 3-D modeling. He is example and delivery. Brent also has experience with thermography and prol Technician.	
01/15 – 0	Responsible for providing topog approximately 5 miles long. Fort	H.004273.5 - I-49 Connector – Lafayette Parish, LA – LA DOTD Responsible for providing topographic surveying services for the I-49 Connector. The project is in a dense urban area and is approximately 5 miles long. Forte and Tablada, Inc. completed laser scanning services for much of the congested corridor as a means to obtaining topographic data without endangering surveyors.	
03/13-07-	Responsible for laser scanning or volume based on scandata. Prov	H.004698 - Almonaster Avenue Lift Bridge - Orleans Parish, LA - LA DOTD Responsible for laser scanning of Almonaster lift bridge and determination of various bridge geometrics and counterweight volume based on scandata. Provided 2-D plan geometry and elevations, as well as coded survey data. Used scanning to perform rail survey for inaccessible areas.	
11/18-04/	Responsible for laser scanning be La 30. A complete Topographic	LA 327 Spur: Staring Lane Ext. Route LA 327-S, East Baton Rouge Parish, LA Responsible for laser scanning between the intersections of La 42 (Burbank Dr.) and Staring Ln. and La 327 (Gardere Ln.) and La 30. A complete Topographic survey including all utilities with depths and all drainage was required, along with finish floor elevations of all buildings that fall within the survey limits.	
01/17-01/	Advanced Measurements technic Detailed 3-D bathymetric data w	Amite River Basin Model-Hydrographic Survey, Livingston Parish, LA Advanced Measurements technician for a multi-beam hydrographic survey for portions of the Amite River and Comite River. Detailed 3-D bathymetric data was collected with R2Sonic 2022 sonar equipment. A high-resolution survey of the Amite River Diversion Weir utilizing a variety of techniques including multi-beam sonar and traditional survey methods was provided.	
01/20-12/		Enhancement – East Baton Rouge Parish, LA cian responsible for all mobile LiDAR acquisition and proces e LiDAR data.	ssing and oversaw the extraction

Firm employed by	Vectura Consulting Services, I	LC
Name Sheelagh	n Brin Ferlito, PE, PTOE	Years of relevant experience with this employer 7
Title Principal		Years of relevant experience with other employer(s)
Degree(s) / Years / S	Specialization	BS / 1988 / Civil Engineering
Active registration r	number / state / expiration date	PE.0025383 / LA / Exp. 09/2023
Year registered	Discipline	Civil Engineering
Contract role(s) / br	ief description of responsibilities.	Traffic Control Design, Traffic Signal Analysis and Design / TMPs / Peer Reviews; Meets MPR 5
Experience dates	Experience and qualifications relevant	to the proposed contract
07/19 - current	MOVEBR New Capacity Projects	Program Management. Baton Rouge, LA
		e New Capacity Projects program management team. Reviews all traffic engineering scope
	of services, traffic / speed data co	lection, traffic design studies, traffic signal design plans, and safety studies.
09/20 – 12/21	H 010960 5 LA 30 Roundabouts	at Tanger I-10, Ascension Parish, LA
07720 12721		temporary traffic signal plans that will be implemented during the roundabout construction
		project involves replacing three existing signalized intersections with multilane roundabouts
		mps and at the Tanger Boulevard. Developed signal timing plans for each phase of the
	construction to maintain progressi	
07/18 – 04/19		
		walk Study and Traffic Signal Construction Plans for the intersection of LA 1 at LA 990 in
	Addis, LA. The study was based o	n DOTD Traffic Engineering Manual Crosswalk Guidelines followed by traffic signal design
	plans based on DOTD requirements. The study included traffic and pedestrian traffic data collection, a speed study, cras	
	analyses, intersection analyses and progression analyses. The signal plans included pedestrian signal equipment, signal	
		sswalk striping, signs, DOTD pay items, estimated quantities, and construction cost.
		OTD Permit Request for Intersection Control Devices on a State Right of Way.
09/17 – 04/18		Crosswalk Study and Traffic / Pedestrian Signal Equipment Design Slidell, LA
		dy for a proposed crosswalk with pedestrian traffic signal equipment and pedestrian
		requirements. Assisted with vehicle and pedestrian data collection, spot speed study,
		data and developed signal timing for pedestrians to cross the street. From the design
00/4/ 04/47	study, a set of Traffic Signal Modification Plans were developed to implement the recommended alternative.	
09/16 – 04/17		
		e 0 Feasibility Study for roundabouts the conformed to DOTD EDSMs and Traffic
		at ten intersections in the Lafayette area. Collected 7-day, 24-hour counts w/ classification,
		and PM peak periods and speed data for mainlines. Brin provide a QC review of the Sidra
		nal timing for 3 intersections for Years 2019 and 2039, AM & PM peak hours and ned in Section 20.2 of TEM. CMF factors were identified for the preferred alternative to
		could be eliminated. Brin provided a QC review of the final draft.
	predict the number of clashes tha	could be eliminated. Brill provided a QC review of the linal draft.

04/14 – 12/14	H.002301 Signal Design for N. Sherwood Forest Dr. Widening Project, Baton Rouge, LA
	Project Engineer responsible charge for data collection and design for three signalized intersections as part of a road
	widening project as per EBR DPW and DOTD requirements. Developed the traffic signal equipment, signal timing and
	communication construction plans, special provision specifications, quantities, and cost estimate. She also performed tasks to
	develop the striping plans and sequence of construction plans which included temporary signal equipment placement due to
	lane shifts during construction.
09/13 – 04/14	S.P. 700-99-0477 Jefferson Hwy. Signal Design, Baton Rouge, LA
	Ms. Ferlito designed traffic signal plans for 11 intersections along Jefferson Highway between College Drive and the I-12 On
	Ramp in Baton Rouge. Design included traffic data collection, traffic signal layout, fiber interconnect layout, fiber splicing
	diagrams, pedestrian crosswalk layout, and sign layout. Design also included traffic signal synchronization signal timing and
	pedestrian signal timing. She prepared estimated quantities, preliminary and final signal construction plans, and specifications.
03/05 – 11/05	Airline Hwy Widening SPN 700-99-0332, Baton Rouge, LA
	Brin designed 8 traffic signals as part of the Airline Hwy. widening project in Baton Rouge. Her design included traffic data
	collection, traffic signal equipment, signal synchronization timing, fiber communication, storage length calculations based on
	queues analyses, special provision specifications, quantities, and cost estimate. This project included fiber design to be the
	first Baton Rouge project to connect video surveillance images and traffic controller information to the ATM / EOC.
02/03 - 01/04	EBR Traffic Signal Systems Phases IV and V SPN 700-17-0172, Baton Rouge, LA
	Brin was the project engineer for the design of 66 signalized intersections on eight arterials in Baton Rouge which included
	traffic data collection, traffic signal equipment, pedestrian crosswalk equipment, emergency vehicle and railroad preemption
	equipment, fiber interconnect equipment as well as traffic signal synchronization. Brin prepared traffic signal construction plans,
	estimated quantities, and specifications.

Firm employed by	Vectura Consulting Services, L	LC	
Name Laurence	Lucius Lambert, II, PE, PTOE, PTP	Years of relevant experience with this employer	7
Title Principal		Years of relevant experience with other employer(s)	18
Degree(s) / Years / S	Specialization	BS / 1997 / Civil Engineering;	
		MS / 2006 / Civil Engineering (Transportation Focus) MBA	/ 2010
	number / state / expiration date	PE.0029901 / LA / Exp. 03/2024	
Year registered	Discipline	Civil Engineering	/TMD /D D : MA : MDD F
	ief description of responsibilities.	Traffic Control Design, Traffic Signal Analysis and Design	n / IMPs / Peer Reviews; Meets MPR 5
Experience dates 07/19 – current	Experience and qualifications relevant	Program Management, Baton Rouge, LA	
	At the beginning of the program, I effectiveness from the travel dema V/C ratios and vehicles hours of de Drive.	Laurence worked with the Capital Region Planning Cornd model to prioritize the MOVEBR project list. Developelay. Laurence also provided peer review for the traffic	oped a list of vehicle miles traveled,
02/20 – 09/21	College Drive Corridor Enhancement from Perkins Road to I-10, Baton Rouge, LA Project Manager to develop Chapter 1 (Data Collection), Appendix A (Initial Data Collection), and Appendix B (Final Data Collection) for proposed improvements at College Drive. Since the I-10 interchange was included in the study, approval from DOTD was required. Collected, turning movement counts, 85% speed data, travel time runs, queue measurements, field observations, verification of Traffic Signal Inventories, and bicycle / pedestrian / transit observations.		
10/17 - 10/18	H.013025 LA 182 (University Avenue) Corridor Planning Study, Lafayette, LA Lead Transportation Engineer for a Corridor Planning Study focused on improving safety and mobility for pedestrian, bicycle, and transit users. Collected AM & PM peak vehicle turning movement counts as well as pedestrian and bicycle counts. Coordinated with the Acadiana Planning Commission to develop growth rates and design year volumes. Performed HCM analysis for 5 intersections along the intersection analyses for the signalized and roundabout controlled alternatives. Included in the study was a safety analyses of five intersections and the intermediate segments. Based on the results of the safety analysis, provided design criteria to the design team for improving safety of pedestrians, bicycles, and vehicles.		
09/16 - 04/17	Lead Traffic Engineer for a DOTD to and projected future traffic variable analyses. Worked closely with the The traffic study examined concep policies related to access manager	41 (I-12 – LA 36) Corridor Study (St. Tammany Parish traffic study for the new LA 3241 alignment with the pues in accordance with standard operating procedures to NORPC and District 62 to develop design year volume to the temperature of the safety and efficiency of the roadwinent. Collected 7-day, 24-hour counts w/ classification eak periods and speed data for mainlines. Developed a	urpose of obtaining both existing sypically performed in these types of se using data the TransCAD model. Way consistent with the latest DOTD on mainlines, turning movement

06/16 - 09/17	H.004490 Stage 0 Roundabout Studies, Lafayette Parish, LA Laurence performed a Stage 0 Feasibility Study for roundabouts at ten intersections in the Lafayette area. The scope was developed based on EDSMs VI.1.1.1 / VI.1.1.5 and DOTD Traffic Engineering Manual Section 20.2. Collected 7-day, 24-hour counts w/ classification, turning movement counts for peak periods and speed data for mainlines. Performed traffic signal warrants analyses, performed a Sidra unsignalized, signalized and roundabout analyses. After the analyses were completed, Laurence developed a report that captured the results.
03/10 - 11/11	S.P. No. 700-09-0171 Stage 0 and 1 Study I-49 Inner City Connector, Shreveport, LA This 3.5-mile route will connect existing I-49 / I-20 interchange to the proposed I-49 / I-220 interchange. After completing the Stage 0, Laurence was the project manager for the traffic analyses for the EA phase. The total traffic analyses effort included over 30 TransCAD Models, 20 interchanges and 70 intersections. Analyses included signalized and unsignalized intersections, basic freeway segments, freeway merge / diverge segments and freeway weaving segments at the studied intersections and interchanges. This project included performing both Interchange Modifications Reports (IMRs) and Interchange Justification Reports (IJRs).
09/06 - 09/07	EBR 06-CS-HC-00012 Downtown Baton Rouge Signal Project, Baton Rouge, LA Laurence was the Project Manager to develop construction plans to upgrade 29 signals in downtown Baton Rouge as part of the EBR Green Light Plan. Laurence developed a design study that included traffic data collection, handicap ramp recommendations, countdown pedestrian signals and internally illuminated street name signs.
04/04 - 09/06	Stage 0 I-10 at Pecue Lane Interchange Justification Study, Baton Rouge, LA Laurence was the lead traffic engineer for a Stage 0 traffic study analyzing the proposed interchange at I-10 and Pecue Lane. Laurence developed current and future traffic volumes based on the CRPC TransCAD model growth rates. Using HCS, Laurence analyzed signalized and unsignalized intersections, basic freeway segments, freeway merge / diverge segments and freeway weaving segments. Laurence also developed a micro-simulation model in both VISSIM and TSIS.

Firm employed by	Vectura Consulting Service	es. II C
Name Vistor C		
	ahagan Farrington, PE, PTOE, RSP	
	raffic Engineer	Years of relevant experience with other employer(s) 7
Degree(s) / Years / S	Specialization	B.S. / 2013 / Civil Engineering
Active registration r	number / state / expiration date	PE. 0042785 / LA / 3/2025
Year registered	2017 Discipline	Civil Engineering
Contract role(s) / br	ief description of responsibilities.	Project Engineer for Traffic Control Design, Traffic Signal Analysis and Design / TMPs / Peer Reviews
Experience dates	Experience and qualifications rele	vant to the proposed contract
04/21 - current	CP No. 16 CI-US-0032 Bus Ra	pid Transit (BRT) Improvement Project, Baton Rouge, LA
		sign study and traffic signal design of 19 signals along three corridors: Plank Road, 22nd et). Kristen assisted the prime consultant with the safety analysis as well.
	The project consisted of collect were also performed to determ analyzed, appropriate crossing Locations were developed that	tudy to evaluate the recommended street crossing treatments of the trail at eight locations. Eing vehicular speed and volume data at the proposed trail crossings. Geometric field checks line if any hazards to pedestrians or cyclists existed. Once the field data was collected and treatments utilizing the FHWA STEP Guide for Improving Pedestrian Safety at Unsignalized included Rectangular Rapid-Flashing Beacons (RRFB) and Pedestrian Hybrid Beacons (PHB's). It is plant for the PHB's at four locations which will be the first implementation of PHB's in the
02/20 – 09/21	Kristen assisted with the data of tube counts, intersection turning	ollection task of the College Drive project limits. Tasks included in data collection were 7-day g movement counts, approach tube counts, unmet demand observations, driveway counts, cycle counts, and weaving counts.
04/19 – 6/21	Project engineer responsible for the impacts of correcting defice shoulders, and adding passing safety analysis including crash a analysis, and No-Build Analysis prepared high level cost estimate purpose and need of the project	ents Stage 0, Vernon and Natchitoches Parishes, LA or a Stage 0 study for 18 miles of two-lane LA 117 from LA 8 to LA 118. The study evaluated ent vertical and horizontal geometry along the corridor, widening for the addition of lanes and turn lanes at strategic locations along the corridor. Responsible for performing the late number method, over-representation, CAT Scan quality assurance, HSM existing safety. Kristen designed high-level concept exhibits, evaluated environmental impacts, and lates and comparison matrices to determine which preliminary alternatives best meet the late. Kristen compiled all findings in the Stage 0 report and coordinated with stakeholders and propose and need of project is met.


Firm employed by	Vectura Consu	lting Services, I	LLC				
Name Reece Ro	odrigue, PE, PTOE, I	RSP ₁	Years of relevant experience with this employer				
	Traffic Engineer		Years of relevant experience with other employer(s) 7				
Degree(s) / Years / S			B.S. / 2013 / Civil Engineering				
Active registration r	number / state / expirat	ion date	PE. 0042074 / LA / 3/31/2024				
Year registered	2017	Discipline	Civil Engineering				
	ief description of respo		Project Engineer for Traffic Control Design, Traffic Signal Analysis and Design / TMPs / Peer Reviews				
Experience dates			t to the proposed contract				
04/21 - current 04/20 - current	Project Engineer for preliminary and final diagrams, pedestriate and pedestrian sign	r the design of al plans for traff an crosswalk lay nal timing.	traffic signal upgrades at 10 intersections. This project included a traffic design report, fic signals that included traffic signal layout, fiber interconnect layout, fiber splicing yout, and sign layout. The design also included traffic signal synchronization signal timing ridge & Tunnel Replacement Public-Private Partnership Project, Belle Chasse, LA				
	Project Engineer what temporary signals is and heights were rewere conducted for analysis portion of the Produced permane bar locations, calcular grade crossings, dedesign engineering contractor.	no designed the secommended for each phase in the Traffic Manality of the Traffic Manality of the Wirilland	the temporary traffic signal for the intersection of LA 23 at Engineers Rd. The design of the chases of construction per anticipated sequence of construction. Temporary pole location for placement for use for all construction phases. Vehicle clearance interval calculations accordance with DOTD and ITE guidance. Responsible for producing the traffic impact agement Plan used in planning for the permanent and temporary signal timing plans. For the LA 23 intersections at Engineers Road and at Burmaster Street. He evaluated STOP and pedestrian clearance intervals, designed the railroad preemption sequence for both ating layout, and developed the interconnect plan. Maintains correspondence with the fellow luct consistency. Reviewed and approved shop drawings that were submitted by the				
02/20 – 09/21							
07/19 – 12/19	Responsible for the determined to mee road widening, sign wiring diagram, and	design of a ful at signal warrant anal face indicati d free operation	affic Signal Design, Walker, LA Ily actuated signalized intersection in the city of Walker, LA. The traffic signal was ts upon completion of the Foxglove subdivision in Livingston Parish, LA. Plans included ion schedule, signal sequence chart, sign schedule, detector schedule, controller timing, n phasing diagram. Reece met with city officials to discuss the feasibility of constructing a alternative measures for improving the intersection.				

Firm employed by	v ELOS			
, ,				
Name Lucas W			Years of relevant experience with this employer	15
Title Presiden	nt		Years of relevant experience with other employer(s)	22
Degree(s) / Years	/ Specialization		MS, Biological Sciences, Southeastern Louisiana University,	, 2005
A			BS, Forest Management, Louisiana State University, 2000	
	n number / state / exp			
Year registered	1 . (1 (Discipline		
* *	brief description of re	l .	Lead – Permit application preparation	
Experience dates	Experience and qua	alitications relev	vant to the proposed contract	
	management. This ind wetland restoration in wetland delineations, regulatory overview a permitting municipal on other public and p	cludes the manage inplementation, go wetland permitt ind guidance, en infrastructure, les private sector env	unding Principal of ELOS. His experience includes environme gement of large-scale, multi-faceted projects, such as disaste government grant management, and complex construction ping, wetland restoration, NEPA compliance, ASTM Phase I Eldangered species surveys, and timber and forest manageme vees, borrow pits, oil and gas exploration, productions, and trironmental-related issues. Mr. Watkins works to ensure that loost-effective delivery of services to clients.	er recovery debris removal efforts, projects. His key strengths include SAs, stormwater management, FERC ent. He has substantial experience in transmission activities as well as working
2017-2018	Environmental Com work. He was respo Highland Road in B	npliance Manag Insible for permaton Rouge to	uild, East Baton Rouge Parish to Ascension Parish, LA ver for this project overseeing all aspects of the project vitting and construction monitoring for the fast-track into LA 73 in Prairieville.	to ensure efficiency and quality
2017-Present	Project Supervisor r field investigations. delineations, cultura	responsible for Mr. Watkins ha al resource con	Services, Ascension Parish, LA staff oversight with to performance of wetland delineat as also assisted the team with permitting all roadway pe sultation, and permitting consultation contract for multi	ermits as part of this <mark>wetland</mark> iple roadway projects.
2016	Principal in Charge from the Natural Re the removal of debi survey the canals ar to obtain the neces of this permitting as	responsible for esources Conse ris from canals and inventory-re sary permits an esistance, wetla	atershed Protection Debris Removal Project, Tangipa program process oversight, which supported the Drain rvation Service (NRCS) through the Emergency Watersh throughout the Parish. Mr. Watkins provided profession lated debris obstructing the canals. His efforts included d procedural services to allow the Parish to clear debris and delineation services, and data collection project for g the storms in August of 2016.	nage District in obtaining funding ned Protection (EWP) Program for nal environmental scientists to I coordinating with the USACE DNR is from the parish's waterways as part

Firm employed by	y ELOS		
Name Brian Fo	rtson	Years of relevant experience with this employer	9
Title Senior P	roject Manager	Years of relevant experience with other employer(s)	30+
Degree(s) / Years	/ Specialization	BS, Wetland Ecology, Southeastern Louisiana University, 19	95
3	'	JD, Civil Law, Loyola University School of Law, 2006	
Active registration	n number / state / expiration date		
Year registered	Discipline		
Contract role(s) / I		Environmental Manager responsible for permit applicatio	ns
Experience dates	Experience and qualifications relev	ant to the proposed contract	
03/22-Present	Fortson provides technical expertise of Technician, Land Use Planner, Environ Parish Government from 1988 to 2013 the Coastal Zone Management Act an Fortson was the Coastal Wetlands Planwith Project Priority List 1 and has project through the permitting process. LADOTD H. 014265: North River Project Manager responsible for project Manager responsi	ng efforts for multiple projects for local development and infront many other projects for which he is not the lead scientist. Moreover, and Coastal Wetland and Environmental Resource is the was responsible for the administration of the St. Tammad was responsible for managing the natural resource permitting, Protection, and Restoration Act (CWPPRA) representations and presented multiple coastal restoration projects and Road Bridge, Tangipahoa Parish, LA reparing a wetland delineation report to obtain a jurisdiction.	Mr. Fortson served as a Planning esources Manager for St. Tammany ny Parish Local Coastal Program under ng efforts for Parish Government. Mr. ive for St. Tammany Parish beginning d facilitated the approval of projects
03/22-Present			
03/22-Present	Lock No. 2 Bridge Replacement, Project Manager responsible for overall and other waters. He also provides coordinates with the SHPO to come SHPO Section 106 desktop review		the potential jurisdictional wetlands red (T&E) species survey and elineation, permit application,
01/22-Present	determination from USACE within biology team conducting the wetla	t. Martin Parish, LA n and preparation of a report to support a wetland deline an approximately 400-acre total project area. He providend delineation. Mr. Fortson and his team obtained informed client and government agencies.	es oversight and direction for the

Firm employed by	, ELOS		
Name Cory Ric	ks	Years of relevant experience with this employer	6
Title Senior Pr	roject Manager	Years of relevant experience with other employer(s)	7
Degree(s) / Years	/ Specialization	BS, Biology, Southeastern Louisiana University, 2015	
Active registration	n number / state / expiration date		
Year registered	Discipline		
Contract role(s) / k	orief description of responsibilities.	Wetlands Delineation Specialist	
Experience dates	Experience and qualifications relevant	t to the proposed contract	
	development, mitigation banks, and in documentation, permitting, wetland c	elineation specialist. Mr. Ricks has led wetland delineation effort nfrastructure developments. He has assisted with National Envi delineations, GIS mapping, and cultural resources for a variety of biologists, and data processors who all assist with a variety of e	ronmental Policy Act (NEPA) f projects. He currently manages a
10/21-Present		a Parish, LA e for performing a wetland delineation to submit a permit or one layout design on approximately 1 acre for the Fox	
07/21-Present	contract to collect data and prepa	ston Parish, LA sponsible for performing wetland delineation and assisted re a report to support a wetland delineation to obtain a ju application for the widening of a 0.25-mile corridor of LA	risdictional determination from
2017-Present	Move Ascension Environmental S Environmental Scientist responsibles resource department with field inv		eations. Assisted ELOS's culture part of this contract to perform
2016-2020	Environmental Scientist responsible findings. Assisted in GIS mapping Biological Assessment Survey. Pro Ricks led efforts on providing stream services including preparing estimates.	ammond Airport Environmental Assessment, Tangipaho e for performing the wetland delineation for all three rout of the Wetlands Findings Report, Phase 1 Environmental A vided a report of the threatened and endangered species arm and waterbody data for each report as part of this conta ates of environmental mitigation costs where ELOS will est apacts, such as wetland mitigation, hazardous waste mitigation	Assessment Survey, and the known in the project area. Mr. tract to perform environmental stimate the cost of mitigation of





17. Firm Experience:

Firm name	digital engineering		Past Performance Evaluation Discipline(s)*		Other (Safety Pro SRTPP)	gram –	
Project name	Bootlegger Road Sidewall	ks			Firm responsibility (prime or sub?) Prime		Prime
Project number	H.013082	Owner's name	Louisiana	Department	of Transportation and Development (L	ADOTD)	
Project location	St. Tammany Parish, LA			Owner's P	roject Manager	Laura Riggs, P.E.	
Owner's address,	phone, email PO Box 942	45, Baton Rouge, LA	90804; 22	25.379.1143,	, laura.riggs@la.gov		
Services commend	ced by this firm (mm/yy)	09/17	Total con	Total consultant contract cost (\$1,000's) \$8		\$89	
Services complete	d by this firm (mm/yy)	9/21	Cost of co	Cost of consultant services provided by this firm (\$1,000's)		\$89	

Describe the project including the firm's role and members involved. (Highlight members to be used in this proposal.)

SIDEWALKS | LADOTD SAFE ROUTE TO PUBLIC PLACES

This project seeks to decrease the number of pedestrian and automobile accidents on Bootlegger Road (formerly LA 1085) in St. Tammany Parish.

Stage 0 Feasibility Study reviewed the alternatives of a 6-foot-wide sidewalk on the north side of Bootlegger Road or a 10' wide shared use path on the south side of the road. This sidewalk/path will connect neighborhoods to the existing park and school, and is part of a phasing plan that will ultimately connect LA1077 to Ochsner Boulevard. Ultimately, the north sidewalk was chosen as the feasibility study determined the south option not constructible within the project budget due to drainage constraints and Right-of-Way issues.

The design project includes a 4,660 foot long by 6-foot-wide concrete sidewalk constructed on the north side of Bootlegger Road near Turnpike Road (LA 1077) to an existing entrance into the Del Sol neighborhood. Five asphalt turnouts/driveways exist along this route were removed and replaced to meet ADA requirements. Handicapped curb ramps were placed at the Bootlegger Road crossing near Coquille. This concrete walk was placed within the existing Right-of-Way. The sidewalk was placed along the edge of the existing drainage swale with an embankment toe where possible, and portions of the project required the closing in of the existing ditch along the roadway and replacing with 15" to 18" subsurface drainage pipe.

Proposed Sidewalk Location.



Key Personnel: Frank Liang, P.E., PTOE, David LeBreton, P.E., PTOE, PTP, RSP₁, Taylor Marino, P.E., PTOE, RSP₁

Firm name	digital engineering	Pas		Past Performance Evaluation Discipline(s)*		Other (Safety Pro SRTPP)	gram –
Project name	Curve Signing and Striping	g (Evangeline)			Firm responsibility (prime or sub?) Prime		Prime
Project number	H.013789	Owner's name	Louisiana	Department	of Transportation and Development (L	ADOTD)	
Project location	Evangeline Parish, LA			Owner's P	roject Manager	Mark Morvant, P.	E.
Owner's address,	phone, email PO Box 942	45, Baton Rouge, LA	4 90804; 22	5.379.1205;	Mark.Morvant@la.gov		
Services commend	ced by this firm (mm/yy)	08/21	Total consultant contract cost (\$1,000's)			\$81	
Services complete	d by this firm (mm/yy)	07/22	Cost of co	Cost of consultant services provided by this firm (\$1,000's)			\$81

SIGNING AND PAVEMENT MARKINGS | LADOTD LOCAL ROAD SAFETY PROGRAM

This project aims to implement signing and striping safety enhancements on seventeen (17) curves totalling 4.65miles, located throughout Evangeline Parish. It originated from the Feasibility Study for H.013789: Curve Signing and Striping (Evangeline) and is intended to improve road safety and reduce the occurrence and severity of crashes in the community.

Under our existing IDIQ Contract for Design of Safety Projects, the Digital Engineering (DE) team conducted a comprehensive field inventory of signing and striping in the designated curves. Utilizing ball banking equipment, the team gathered necessary data to develop appropriate measures for each location. Based on the field inventory, DE determined the signing and striping requirements for each curve, resulting in a final set of plans and an engineer's opinion of probable cost.

During the development of the 100% Final Plans, DE collaborated extensively with LADOTD to develop a standardized template for the layout and format of signage and striping plan sets for the Safety Program. Numerous elements from DE's plans for this project were utilized as the template for future signing and striping safety projects going forward.

The proposed signing and striping enhancements, once installed, are expected to contribute to a reduction in crashes and severity. This will create a safer driving environment within the community, improving overall road safety.



Field Survey of Existing Conditions

Key Personnel: Frank Liang, P.E., PTOE, Stephanie Turner, P.E., David LeBreton, P.E., PTOE, PTP, RSP1, Michael Flynn, P.E., Michael Cochran

Firm name	digital engineering			Past Performance Evaluation Discipline(s)*			gram –
Project name	New Orleans DPW SRTS S	idewalk Project		Firm responsibility (prime or sub?)		o?)	Prime
Project number	H.009308	Owner's name	Louisiana	Department of	Transportation and Development (L	ADOTD)	
Project location	New Orleans, LA			Owner's Proj	ject Manager	Laura Riggs, P.E.	
Owner's address,	phone, email PO Box 942	45, Baton Rouge, LA	90804; 22	25.379.1143, la	ura.riggs@la.gov		
Services commend	ced by this firm (mm/yy)	11/17	Total con	Total consultant contract cost (\$1,000's)			\$192
Services complete	ed by this firm (mm/yy)	Ongoing	Cost of consultant services provided by this firm (\$1,000's)			\$192	

PEDESTRIAN ENHANCEMENTS, SIDEWALK, TRAFFIC ENGINEERING, AND SIGNING AND PAVEMENT MARKING PROJECT | SAFE ROUTES TO PUBLIC PLACES

The goal of this project is to implement safety improvements along corridors and intersections to increase the number of students who walk and bike to five (5) schools throughout Orleans Parish: Einstein Charter Elementary, Einstein Charter Middle, Success Preparatory Academy, Audubon Charter School, and E.P. Harney Spirit of Excellence Academy Charter School.

During the Feasibility Phase, DE met with the LPA and SRTS/SRTPPP Project Manager to review the project goals, conduct a site visit to observe each of the locations, and prepare a project report that included a detailed project scope, cost estimates for engineering and construction, and a time schedule for project completion. The typical scope for all five sites included removal and replacement of over 5,000 square yards of concrete sidewalks, 82 (each) handicapped curb ramps, and over 5100 linear feet of high visibility crosswalk striping and stop bars at intersections. Outside of the typical scope, the project included a number of safety features at the sites:

- In line with the City of New Orleans' Bicycle Master Plan, a 10' wide multi-use path spanning over 3,600 linear feet is being placed in the median along Michoud Boulevard adjacent to the Einstein Elementary and Middle School Sites
- Audubon Charter and E.P. Harney will receive Flashing Beacons to increase awareness of pedestrians in their school zones
- Success Preparatory and E.P. Harney will receive pedestrian signal heads (w/ APS) retrofitted onto existing signals at key intersections adjacent to the school sites, with Success Preparatory's area also implementing a Pedestrian Hybrid Beacon Assembly (HAWK) near the Lafitte Greenway, a highly traveled and key pedestrian/bicycle corridor
- Lastly, the scope in the Success Preparatory area required a road diet on Bienville Street from N. Carrolton Street to Jefferson Davis Parkway to implement a buffered bicycle lane and striped parking area. The corridor received bicycle lane pavement markings, legends, and flex posts to increase safety for bicycle users along this corridor

All installation of pedestrian crosswalks and countdown signals required approval from the District Traffic Operations Engineer in accordance with LADOTD policies and procedures. All work will be in accordance with LADOTD standards and requirements and the latest edition of the MUTCD. Key components to the project were communication and collaboration as LADOTD (HQ & District), the LPA, five schools, and the CNO Bicycle Committee were all involved in this project.

Key Personnel: Frank Liang, P.E., PTOE, David LeBreton, P.E., PTOE, PTP, RSP1, Taylor Marino, P.E., PTOE, Michael Flynn, P.E.

Firm name	digital			Past Performance Evaluation Discipline(s)*			gram –
Project name	Local Road Safety Program	n: Marconi Drive Sh	ared-Use P	ared-Use Path Firm responsibility (prime or sub		o?)	Prime
Project number	H.012473	Owner's name	Louisiana	Department of	Transportation and Development (L	ADOTD)	
Project location	New Orleans, LA			Owner's Project Manager		Laura Riggs, P.E.	
Owner's address,	phone, email PO Box 942	45, Baton Rouge, LA	4 90804; 22	25.379.1143, la	ura.riggs@la.gov		
Services commend	ced by this firm (mm/yy)	02/17	Total con	Total consultant contract cost (\$1,000's)			\$135
Services complete	ed by this firm (mm/yy)	10/19	Cost of consultant services provided by this firm (\$1,000's))'s)	\$97

SIDEWALK AND PEDESTRIAN ENHANCEMENTS | LADOTD LOCAL ROAD SAFETY PROJECT

DE provided engineering services for the feasibility study and design to decrease the number of leisure bicyclists and pedestrians from traveling on Marconi Drive in New Orleans City Park by installing a new, 10-foot wide shared-use path along Marconi Drive within City Park, between Harrison Avenue and Zachary Taylor Drive. This new path connects to a recently completed shared-use path that terminates at the intersection of Harrison Avenue and Marconi Drive in City Park.

For the feasibility study, DE conducted meetings and site visits with LADOTD and New Orleans City Park representatives to further refine the goals and construction cost estimate of this project. A major hurdle of this project was determining the alignment of the proposed path due to the numerous 100+ year old live oak trees that lined the path's corridor along Marconi Drive. DE collaborated with a landscape architect and arborist to determine an alignment which would not jeopardize the health of the trees. All of the recommendations from the Feasibility Report could be constructed within the awarded grant amount. The scope for this project that was developed from the findings of the Feasibility Report was to construct over 3200 linear feet of 10' wide concrete shared-use path within the limits of City Park. For the 860 linear feet that is in conflict with tree roots, a raised boardwalk was designed to avoid the roots. The boardwalk includes curbing and scuppers for proper drainage and the decking is specified to be of a composite material for longevity. Handicapped curb ramps were also upgraded at intersections and high visibility crosswalk striping was placed at the request of the LPA.

A traffic engineering study was required for the approval of crosswalk striping for a midblock crossing at Magnolia Drive at the request of the LPA. This crossing was crucial for the shared-use path as Magnolia Drive is a main ingress/egress point into City Park. The study was coordinated with and approved by the District DTOE. Our team worked with the LPA on relocating parking along Marconi Drive and the removal and replacement of wooden bollards in the area, requiring a technical specification and design detail for the new ones being placed. The raised boardwalk also required special design details and a technical specification. All work was conducted in accordance with LADOTD standards and requirements and the latest edition of MUTCD. The AASHTO Guide for the Development of Bicycle Facilities was utilized during the design as well.

During the construction of this LRSP project, DE played a crucial role in ensuring the preservation of the 100+ year old oak trees along the entire project length. They provided assistance in the construction layout of the path, prioritizing the protection of these trees. DE participated in the construction of the proposed boardwalk, as there were concerns regarding the suitability of the composite material chosen and the stringer spacing and installation methods employed by the contractor. DE collaborated with LADOTD's CE&I consultant to review these concerns and offer guidance on the design concept and the contractor's installation approach.

Key Personnel: Frank Liang, P.E., PTOE; David LeBreton, P.E., PTOE, PTP, RSP1; Taylor Marino, P.E., PTOE, RSP1

Firm name	digital			Past Performance Evaluation Discipline(s)*			gram –
Project name	Audubon Avenue and Ard	loyne Drive Mini Ro	undabout	rindabout Firm responsibility (prime or sub?)			Prime
Project number	H.012479	Owner's name	Louisiana	Department	of Transportation and Development (L	ADOTD)	
Project location	Thibodaux, LA		Owner's Project Manager		Laura Riggs, P.E.		
Owner's address,	phone, email PO Box 942	45, Baton Rouge, LA	90804; 22	25.379.1143,	, laura.riggs@la.gov		
Services commend	ced by this firm (mm/yy)	06/16	Total con	Total consultant contract cost (\$1,000's)			\$85
Services completed by this firm (mm/yy) 10/18			Cost of consultant services provided by this firm (\$1,000's)			\$71	

LADOTD ROAD SAFETY IMPROVEMENTS

DE provided engineering services for the Stage 0 Feasibility Study and design of a new miniroundabout at the intersection of Audubon Avenue and Ardoyne Drive in Thibodaux on Nicholls State University's campus. The goal of the installation of this mini-roundabout was to improve safety by eliminating the existing 4-legged approach's unconventional 3-way stop controlled intersection and reduce speeding and congestion at this intersection.

During the Feasibility Phase, DE met with the LPA and LRSP Project Manager to review the project goals, conduct a site visit, and prepare a project report that included a detailed project scope, cost estimates for engineering and construction, and a time schedule for project completion. Traffic and Accident Data was also investigated as part of this Study.

From the Stage 0 Feasibility Report, the design project scope was determined to provide for the design of a 15-foot-wide travel lane roundabout circle and a 50-foot diameter island in the center of the roundabout. The median island included a traversable curb and apron to allow

Completed Mini-Roundabout, the first in the State of Louisiana.



heavy vehicles to maneuver through the roundabout intersection. The design also included entry curves and exit curves from all four directions at the intersection, with incorporation of splitter islands. Because of the amount of daily pedestrians, the campus has, crosswalks were incorporated as they were essential for this intersection. These crosswalks were placed at each leg along with the installation of ADA compliant handicapped curb ramps, and the installation of pertinent roadway signage and striping. All work was conducted in accordance with LADOTD standards and requirements and the latest edition of the Manual on Uniform Traffic Control Devices (MUTCD).

This project required extensive outreach and coordination with the City of Thibodaux and especially with Nicholls State University since Ardoyne Drive was owned by this entity. Ultimately, this project was bid and construction was completed in October 2018.

Key Personnel: Frank Liang, P.E., PTOE, David LeBreton, P.E., PTOE, PTP, RSP₁, Taylor Marino, P.E., PTOE

Firm name	FORTE & TABL	.ADA	Past Perf	ormance Ev	valuation Discipline(s)*	Road, Survey, Bri Right-of-way	dge, Env.,
Project name	Cook Road Improvements				Firm responsibility (prime or sub?)		Prime
Project number	F&T #83145	Owner's name	Livingston	Parish Cour	ncil		
Project location	Livingston Parish, LA			Owner's P	roject Manager	Layton Ricks, Parish	n President
Owner's address,	phone, email P.O. Box 42	7, Livingston, LA 70	754, 225-68	6-2266; Irick	ks@lpgov.com		
Services commend	ced by this firm (mm/yy)	0/12	Total consultant contract cost (\$1,000's)				\$2,833
Services completed by this firm (mm/yy) Ongoing			Cost of consultant services provided by this firm (\$1,000's))'s)	\$2,833

TOPGRAPHIC SURVEYING AND ROW MAPPING SERVICES

Forte and Tablada performed comprehensive engineering and *surveying services* for this project that designed improvements to an existing section of two-lane roadway and an unimproved area with the construction of a four (4) lane boulevard section from LA Hwy 16 (Pete's Hwy) to LA Hwy 1026 (Juban Road), along with several bridges. The project typical section included a grass median (including turn lanes) with lighting and sidewalks on both sides of the road. Due to other projects and anticipated growth in the project area, this project also includes a multi-lane roundabout at the intersection of Cook Road and Pete's Hwy. This project included 2- 180' long reinforced concrete span bridges. A HEC-RAS hydraulic model was created to evaluate the bridge's performance. A no-rise certificate was also required for this project. The structures were analyzed in accordance with LA DOTD Hydraulics Manual. Services provided for this project include project management, a Line and Grade Study, *Topographic Surveying*, Environmental Services, *Property Surveying*, *Right-of-Way Mapping*, *Title Take Offs*, Design Engineering,

Construction Engineering, and Resident Project Representative Services for the proposed construction. The engineering design was completed January 2022, and construction phase is currently underway.



Key Personnel: Ross Wilson, PLS, Project Surveyor, Jace Ricard, PLS, Project Surveyor

Firm name	FORTE & TABI	_ADA	Past Perf	Past Performance Evaluation Discipline(s)*		Survey, Right-of-	way
Project name	LA 327 Spur: Staring Lane	A 327-S	Firm responsibility (prime or sub?)			Prime	
Project number	S.P. No. H.011684.5	Owner's name					
Project location	East Baton Rouge Parish, L	A		Owner's P	Project Manager	Barrett Smith	
Owner's address,	phone, email 1201 Capito	ol Access Road, Bato	n Rouge, L	A 70804, 225	5-379-1292		
Services commend	nenced by this firm (mm/yy) 11/18 Total c			Total consultant contract cost (\$1,000's)			\$204
Services complete	ed by this firm (mm/yy)	12/21	Cost of consultant services provided by this firm (\$1,000's)		\$204		

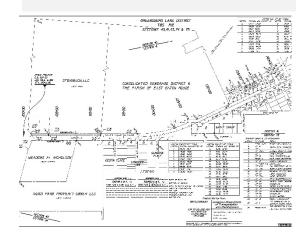
TOPOGRAPHIC SURVEYING SERVICES

Forte and Tablada completed a topographic survey for a new route which is located in East Baton Rouge Parish, between the intersections of LA 42 (Burbank Drive) and Staring Lane and LA 327 (Gardere Lane) and LA 30. A *complete topographic survey* including all utilities with depths and all drainage was required, along with finish floor elevations of all buildings that fall within the survey limits. The survey was completed in accordance with LA DOTD Location and Survey's policies and procedures. Forte and Tablada also performed a *Title Take-offs* and *Property Surveys* for the proposed route in accordance with La DOTD's policy and procedures. The Property Survey involved the research, field investigations and boundary analysis for 35 properties within East Baton Rouge Parish.

Key Personnel: Brad Holleman, P.L.S., PE, Surveyor- in-Charge (Property Survey), Ross Wilson, P.L.S., Project Manager, Jace Ricard, P.L.S., Project Surveyor, Rachel Waldroup, P.L.S. (Property Survey), Brent Campbell, AMM Technician



Figures: Topographic Survey of the Nicholson/Gardere Intersection and Property Survey Deliverable for Staring Lane Extension



Firm name	FORTE & TABLADA		Past Perf	Past Performance Evaluation Discipline(s)*		Survey	
Project name	Florida Boulevard Mobile Lidar			Firm responsibility (prime or sub?)			Prime
Project number		Owner's name	East Bator	n Rouge Pari	ish Council		
Project location	East Baton Rouge Parish			Owner's Project Manager Fred Raiford		Fred Raiford	
Owner's address,	phone, email 222 St. Loui	s Street Baton Roug	e, LA, 225-3	389-3123			
Services commenced by this firm (mm/yy) 04/21		Total consultant contract cost (\$1,000's)			\$753		
Services completed by this firm (mm/yy) Ongoing		Cost of consultant services provided by this firm (\$1,000's))'s)	\$753		

MOBILE LIDAR

Forte and Tablada was selcted by East Baton Rouge Parish to perform a *topographic survey* with an existing drainage map and engineering services along Florida Boulevard from 22nd Street to Airline Highway in Baton Rouge. The project consisted of 4.5 miles along an urban corridor. There were two primary challenges overcome by Forte and Tablada during the topographic survey; high traffic volume and drainage. High traffic volumes along the corridor made conventionally surveying the 6 lane roadway difficult and dangerous. Forte and Tablada was able to overcome this challenge by utilizing our *terrestrial mobile mapping system* (pictured). The mobile mapping system allows for the collection of survey quality data (pictured) while driving the posted speed limit. The point cloud dataset is processed and features are extracted into a CAD drawing. The final deliverable for this project was an AutoCAD drawing, but the point cloud dataset has been utilized for multiple purposes beyond the topographic survey, including an abandoned driveway assessment. Secondly, drainage along this corridor was challenging due to the many modifications on the subsurface drainage network over the last 75 years. Forte and Tablada was able to utilize *terrestrial scanning* technology to map selected subsurface drainage systems. Overall, this project demonstrates Forte and Tablada's ability to survey complex drainage networks and urban corridors.



Figures: Terrestrial Mobile Mapping System and Florida Boulevard Corridor



Key Personnel: Bradley S. Holleman, P.L.S., Ross Wilson, P.L.S., Surveying, Brent Campbell, AMM Technician

Firm name	Vectura Consulting Servi	Past Perf	Past Performance Evaluation Discipline(s)*			Traffic, Data Collection	
Project name	I-12 To Bush – LA 3241 (I-12 – LA 36) Corridor Study				Firm responsibility (prime or sub	?)	Sub
Project number	H.004957.5	Owner's name	DOTD				
Project location	Lacombe, LA			Owner's Proj	ect Manager	Joachim C Umed	zulu, P.E
Owner's address,	phone, email 1201 Capito	ol Access Road, Bato	n Rouge, L	4 70802, 225-37	79-1386, Joachim.Umeozulu@la.gov		
Services commenced by this firm (mm/yy) 09/16			Total consultant contract cost (\$1,000's)			\$1,895	
Services completed by this firm (mm/yy) 05/17			Cost of consultant services provided by this firm (\$1,000's)			\$84	

As part of the DOTD TIMED program, Vectura prepared a formal traffic study for the new alignment of LA 3241. The traffic study examined concepts that improved the safety and efficiency of the roadway consistent with the latest DOTD policies related to access management and complete streets. The study included analyses for intersection and corridor improvements such as median openings, spacing of openings, signalized, unsignalized and roundabout intersections.

Task 1 Data Collection

Vectura collected the following traffic data for 10 intersections:

- 7-day (mainlines) and 2-day (side streets) 24-hour tube counts with vehicle classification
- Turning movement counts for morning and evening peak periods
- 15-minute driveway counts
- Traffic Signal warrants, radar speed studies and sight distance evaluation
- Developed growth rate methodology and AM and PM peak forecast traffic volumes

Task 2 Traffic Study

This task included a roundabout study as defined in EDSM VI.1.1.5, VI.1.1.1 and DOTD Traffic Engineering Manual Section 20.2. This task included the following elements:

- Performed Vistro and Sidra analyses for existing conditions
- Performed Vistro and Sidra analyses for Implementation and Design Years.
- Intersection alternatives included restricted median openings, signalized and unsignalized intersections, median U-turns at existing signal locations, restricted crossing U-turn (RCUT) intersections, and roundabouts
- Developed Vissim model of the preferred corridor layout
- Developed Draft Traffic Study Report (3 copies)

Task 3 Safety Analyses

• Developed 3-year crash analyses report as per DOTD standards

BUSH BUSH LA DOTD

Key Personnel: Brin Ferlito, Laurence Lambert, Bridget Robicheaux, Reece Rodrigue, Kristen Farrington and Clara Foshee

Firm name	Vectura Consulting Servi	Past Perf	Past Performance Evaluation Discipline(s)*			Traffic, Data Collection	
Project name	East Baton Rouge Parish MOVEBR (\$912 Million Dollar) Program			Program	Firm responsibility (prime or sub	?)	Sub
Project number	CP No. 19-CS-HC-0001	Owner's name	East Bator	n Rouge Parish			
Project location	Baton Rouge, LA			Owner's Proj	ject Manager	Tom Stephens, P	Е
Owner's address,	phone, email 1100 Laurel	Street Baton Rouge	, LA 70802	, (225) 389-318	6 ext 5634, TStephens@brla.gov		
Services commend	vices commenced by this firm (mm/yy) 07/19 Total consultant contract cost (\$1,000's)				na		
Services complete	oleted by this firm (mm/yy) 12/22 Cost of consultant services provided by this firm (\$1,000's)			\$873			

As part of the East Baton Rouge Parish MOVEBR (\$912 Million Dollar) Program, Vectura currently provides traffic engineering services for all Capacity Projects. Vectura routinely collaborated with EBR Parish and DOTD Stakeholder such as Section 27, Safety Section, and DOTD District 61. The primary task was to peer review all traffic-related deliverables from consultants for 25 capacity projects to date. Submittal review in various stages included but not limited to the following:

Scope

Purpose and need, contract scopes, manhours and fees

Data Collection

• Raw tube counts, peak period determination, signalized / unsignalized intersection turning movement counts, unmet demand, explanation for any count discrepancies, speed data, peak period observations, geometric field documentation, sight distance, warrants analyses

Design Year Volume Development

 Travel Demand Model data, Growth rate methodologies in accordance with NCHRP 765, design year volume development

Existing and No Build Analyses

- HCS, Synchro, SIDRA, VISSIM, analyses for existing and No Build conditions based on traffic volumes, lane usage, truck
 percent, required SIDRA roundabout settings, speed, and Traffic Signal Inventory form information
- CATScan, collision diagrams, conflict points, crash analyses report as per DOTD standards
- Defined problems

Tier 1

• Preliminary high-level list of alternatives based on defined problems and established comparison criteria.

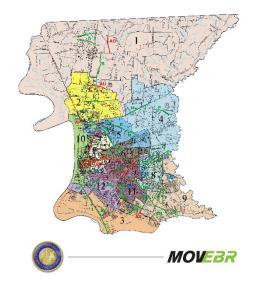
Build Year Alternative Analyses

- Reviewed traffic volume redistribution, alternative conceptual layouts included access management, restricted median openings, signalized /unsignalized intersections, median U-turns at existing signal locations, RCUT intersections, and roundabouts
- Turn lane calculations, AutoTURN, construction cost estimates

Design

- Confirmed design plans matched recommendations in the Traffic and Design Studies
- Reviewed construction plans including geometric layout, striping, signs, roundabout and traffic signal design
- Plan in Hand, coordinated with EBR TED, DOTD, utilities, consultant team

Key Personnel: Brin Ferlito, Laurence Lambert, Bridget Robicheaux, Reece Rodrigue, Kristen Farrington and Clara Foshee



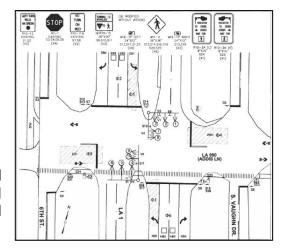
Firm name	Vectura Consulting Services, LLC			Past Perf	Past Performance Evaluation Discipline(s)*			Traffic, Data Collection	
Project name	LA 1 at LA 990 Crosswalk Study and Traffic Signal Desig			gnal Desig	n	Firm responsibility (prime or sub?)		Prime	
Project number	H.011558		Owner's name	West Batc	n Rouge Parish	Government			
Project location	Addis, LA		Owner's Project N			ect Manager	Kevin Durbin, P.E	., AICP	
Owner's address,	phone, email	880 N. Alex	ander Avenue Port A	Allen, LA 70	767 (225) 336-2	2434 Kevin.Durbin@wbrcouncil.org			
Services commend	ced by this firn	n (mm/yy)	11/20	Total consultant contract cost (\$1,000's)				\$22	
Services complete	d by this firm	(mm/yy)	12/21	Cost of consultant services provided by this firm (\$1,000's)			's)	\$22	

Vectura was hired by West Baton Rouge Parish to perform a Crosswalk Traffic Engineering study and to develop Traffic Signal Design plans for the intersection of LA 1 and LA 990 (Addis Lane) in Addis, LA. The crosswalk was first conceptualized as part of a trail that connects the Mississippi River Trail to points west of LA 1 in the West Baton Rouge Parish Comprehensive Plan (PlanWEST) dated 9/22/11 as well as included in a Stage 0 report titled CMAQ Proposal WBR-2 dated 04/30/14.

A Crosswalk Traffic Engineering Study was performed based on the Traffic Engineering Manual (TEM) Section 3B.2.9, Section 20.2 & EDSM VI.3.1.6 Section 5 and included the following elements:

- Collected 24-hour traffic approach volumes, speed data, crash history and sight distance
- Collected AM and PM peak hour vehicle and pedestrian turning movement counts
- Developed safety analyses using 3-year crash data from Crash1 as per DOTD standards
- Performed pedestrian crosswalk warrants as per TEM Section 3B.2.9
- Performed AM and PM Peak signal timing and progression for existing conditions
- Performed AM and PM Peak **signal timing and progression** for future conditions

Traffic Signal Construction Plans was performed for LA 1 at LA 990 based on the latest DOTD Traffic Signal Inventory v3.2, DOTD Signal Design Manual, MUTCD & EDSM VI.3.1.6 Section 5. This task included signal timing parameter calculations, signal equipment layout, wiring diagram, DOTD pay items, estimated quantities and construction cost.



Vectura also assisted with the DOTD Permit Request for Intersection Control Devices on a State Right of Way

Key Personnel: Brin Ferlito, Laurence Lambert, Bridget Robicheaux, Reece Rodrigue

Firm name	ELOS Environmental, LLC	Past Perfe	Past Performance Evaluation Discipline(s)*				
Project name	Louisiana Department of (DOTD) Rural Bridges Pro	Transportation and Development oject.		nt	Firm responsibility (prime or sub?)		Prime
Project number		Owner's name	Louisiana	Louisiana Department of Transportation and Development (LADOTD)			
Project location	Multiple Locations, LA			Owner's P	roject Manager	Nick Matherne	
Owner's address,	phone, email Burke-Klein	oeter, Inc, 4176 Can	al Street, No	ew Orleans,	LA 70119, (504) 486-5901, nicholasmat	herne@bkiusa.com	า
Services commenced by this firm (mm/yy) 2022		Total consultant contract cost (\$1,000's)		\$192			
Services completed by this firm (mm/yy) Ongoing		Cost of consultant services provided by this firm (\$1,000's)		\$192			

LADOTD ENVIRONMENTAL PERMITTING SERVICES

ELOS Environmental was contracted by DOTD for environmental services as part of the DOTD Rural Bridges Replacement Initiative. The project's purpose is to replace aging and degrading bridges in rural areas throughout Louisiana. The deteriorating condition of these bridges poses significant safety risks and impedes the efficient movement of people, goods, and services in rural communities. The Rural Bridges Replacement Initiative aims to enhance the transportation infrastructure by replacing these outdated structures with modern, structurally sound brides. ELOS is responsible for conducting Wetland Delineations at 16 bridges. This crucial step involves assessing and mapping the extent and boundaries of wetlands present within and adjacent to the project sites. We conducted field surveys, carefully analyzing vegetation and soil composition to accurately determine the boundaries and classifications of wetlands in accordance with established regulatory guidelines. ELOS is preparing and sending out a Solicitation of Views as part of the requirements of the National Environmental Policy Act (NEPA) of 1970 for federally funded projects. ELOS is also responsible for preparing and submitting permit application packets to the United States Army Corps of Engineers (USACE) and Louisiana Department of Natural Resources (DNR) for Section 10/404 authorization, or Coastal Use Permits, where appropriate. These permit application packets are comprehensive documents that outline the project details, including bridge replacement plans, wetland delineation findings, and any other relevant environmental considerations. ELOS acts as a liaison between the project stakeholders and the regulatory agencies, facilitating a smooth and efficient permitting process. They engage in frequent communication with the USACE and LDNR to address any inquiries, provide additional information as needed, and ensure compliance with all applicable regulations. ELOS ensures that the bridge replacement projects can proceed in an environmentally responsible

Firm name	ELOS Environmental, LLC		Past Perf	Past Performance Evaluation Discipline(s)*		Environmental	
Project name	I-10 Highland LA 73 Design-Build			Firm responsibility (prime or sub?)		Prime	
Project number		Owner's name	Sigma Co	nsulting Gro	up, Inc.		
Project location	East Baton Rouge Parish, L	A to Ascension Paris	h, LA	Owner's P	roject Manager	Robbie Lear	
Owner's address,	phone, email Sigma Cons	ulting Group, Inc., 1	0305 Airline	e Hwy Baton	Rouge, LA 70816, 225.298.0800, rlear	@sigmacg.com	
Services commenced by this firm (mm/yy) 08/2017 Total consultant contract		tract cost (\$1,000's)		\$33			
Services completed by this firm (mm/yy) 07/2018			Cost of consultant services provided by this firm (\$1,000's)		\$33		

LADOTD ENVIRONMENTAL PERMITTING SERVICES

ELOS was contracted to act as the environmental compliance manager responsible for permitting and construction monitoring for the fast-track interstate widening project from Highland Road in Baton Rouge to LA 73 in Prairieville. The project included widening an approximately 6-mile stretch of I-10, a quarter mile west of the I-10 Highland Road interchange to east of the I-10/LA 73 interchange, from two lanes in each direction to three. In addition to renewing Section 10/404 and Scenic Stream permits, ELOS was responsible for the preparation of stormwater management, pollution prevention, and impact mitigation planning for all features of the project including staging, construction, and permanent areas.

Firm name	ELOS Environmental, LLC	Past Perf	Past Performance Evaluation Discipline(s)* Environmental				
Project name	LA-3234 Extension			Firm responsibility (prime or sub?)			Prime
Project number		Owner's name	Owner's name N-Y Associates, Inc.				
Project location	Tangipahoa Parish, LA			Owner's Project Manager Bruce J. Richard			3
Owner's address,	phone, email N-Y Associa	tes, Inc. 2750 Lake V	/illa Drive, N	Metairie, LA	70002, 504.885.0500 ext 108, brichards	@n-yassociates.co	m
Services commenced by this firm (mm/yy) 01/2017		Total con	Total consultant contract cost (\$1,000's)			\$101,383	
Services completed by this firm (mm/yy) 08/2019			Cost of consultant services provided by this firm (\$1,000's)			\$101,383	

ENVIRONMENTAL PERMITTING SERVICES

ELOS was contracted to provide environmental services for LA-3234 Extension from LA-1065 to the Hammond Airport. These services included preparing estimates of environmental mitigation costs whereas ELOS estimated the cost of mitigation of any unavoidable environmental impacts, such as wetland mitigation, hazardous waste mitigation, or cultural resource mitigation. By estimating the costs associated with mitigating these impacts, ELOS provided the necessary information for project planning, budgeting, and compliance with environmental regulations. A wetland delineation was performed to establish an opinion on the presence and potential extent of jurisdictional "wetlands" and/or "other waters of the U.S." in accordance with the requirements of the USACE. The wetland delineation provided crucial information and served as a foundation for developing appropriate mitigation strategies, ensuring compliance with wetland protection regulations, and minimizing the project's impact on wetland ecosystems. A Phase I Environmental Site Assessment was conducted based on the information contained in the feasibility study. The Phase I ESA has four components: Records Review, Site Reconnaissance, Interviews, and Reporting. The Phase I ESA provided valuable insights into potential environmental liabilities and allowed for appropriate planning and risk management strategies to be implemented during the road extension project. During ELOS's field surveys, a Biological Survey was conducted for threatened and/or endangered species suspected to be in the project area. ELOS confirmed all federally and state-listed species within the project area prior to field surveys via desktop investigation. ELOS helped ensure compliance with applicable environmental regulations, implement mitigation measures, and minimize disturbances to vulnerable ecosystems.



DE TEAM + LADOTD: SAFETY BY THE NUMBERS



18. Approach and Methodology:

WE UNDERSTAND YOUR CHALLENGES...

This IDIQ Contract for Design of Safety Projects will require a team capable of delivering cradle-to-grave support to the Local Public Agency (LPA) and LADOTD, from the Stage 0: Feasibility Study through the Letting and Construction Support Phase services. The DE team intimately understands this Program and will provide a highly experienced team for the duration of this IDIQ as well as technical staff including Project Managers and Engineers with the relevant experience to solve your challenges, which we've highlighted below.

To date our team has performed studies, design, and/or construction engineering and inspection on 62 LADOTD/LPA Projects through the Safe Routes to School (SRTS), Safe Routes to Public Places (SRTPPP), and Local Road Safety Programs (LRSP).

Through this valuable experience, we have successfully coordinated with 36 different Local Public Agencies (LPAs) across Louisiana, encompassing both rural and urban regions of the state. Over a span of 14 years, our team has had the privilege of collaborating with twelve of these LPAs on multiple occasions, and we have worked closely with four LPAs on more than four occasions, demonstrating the strength and continuity of our partnerships.

The DE team's Project Manager, Frank Liang, P.E., PTOE has over 28 years of professional experience for transportation related projects throughout the State of Louisiana, including a multitude of LADOTD projects. Our Principal in Charge, David LeBreton, P.E., PTOE, PTP, RSP¹ has been a Project Manager/Engineer for the firm throughout the 14 years we have assisted LADOTD with these safety programs and has developed a wealth of knowledge for this program. Alan Krouse, P.E., our QA/QC Manager, has over 46 years of experience with the majority working with DOTD in planning, feasibility studies, roadway design, highway safety, and ADA improvements.

This experience is vital to the completion of each task order as it will aid in fast tracking each project to get these important safety implementations on the streets. Frank will be the main point of contact with the LPA and LADOTD, and will be responsible for scoping the project, negotiating contract fees, tracking the project budgets, and tracking the project schedule from start to finish as well as keeping all parties informed on project status.

In anticipation of serving as your retainer engineer, we are thoroughly familiar with the requirements of each of the potential types of task orders identified in the RFQ as a result of our involvement in assisting with the development of this program the last 14 years. Our most effective means of carrying out these tasks will be to work directly as an extension of LADOTD's staff with the LPA. In this capacity, it allows us to be proactive while also able to quickly react and provide the solutions LADOTD needs in order to move projects to construction.

With the evolution of flexible working, DE has initiated and adapted alternative ways to communicate and collaborate throughout the project's lifecycle. Some examples include holding Zoom Meetings, Microsoft Teams Collaborations, and conference calls to keep project schedules on track.

DE + LADOTD LRSP

Since 2009, we have successfully moved 39 SRTS, SRTPPP, and LRSP projects to the bidding and construction phases allowing the Highway Safety Improvement Program (HSIP) funds to be utilized year in and year out as intended.

Virtual Plan-In-Hand meetings with LADOTD and the LPA via Zoom for smaller striping and pavement marking projects have become a typical occurrence now in the current program.

APPROACH & METHODOLOGY

The following pages include a detailed definition for the specific items and knowledge we anticipate will be imperative to the success of this contract.

Stage 0: Feasibility Studies

The Feasibility Studies associated with these Safety Projects are not the standard LADOTD Stage 0: Feasibility and is more of a "scoping" report. The DE Team has successfully completed 36 Project Feasibility Studies for 36 LPAs on similar projects listed in the RFQ's Scope of Services. With each LPA in our state having different types of representatives (technical and non-technical) as the responsible charge for their projects, this feasibility report is crucial in making sure the LPA has submitted and understands the scope of work for the project and that it meets LADOTD requirements.

During the project kick-off meeting, the feasibility study scope must be fully reviewed and established between LADOTD, the LPA, and the consultant. After the kick-off meeting, our team can investigate the site and develop the study which typically includes a narrative on the engineering scope of work, project limits plan sheet/map, preliminary construction cost estimate using LADOTD items, engineering labor compensation (w/ proposed project index), project design, and construction schedule. Working with the LPA on finalizing the scope is crucial and sometimes an iterative process. Making sure the LPA understands the process is key to moving these studies quickly.

Once the study information is compiled, the feasibility study will be submitted to LADOTD for review which is completed within 30 days from the kickoff meeting notice to proceed and typically finalized within 60 days after review and comment by LADOTD and the LPA. The review and comment process can be iterative as well as the LPA typically has a number of factors to consider such as budget, right of way, utility conflicts, and the actual schematic design.

Because DE has been involved with this program for 14 years, our team is very familiar with designing these safety projects. This allows us to incorporate our lesson learned into our feasibility studies and designs. For example, we have recently had a number of projects that have been delayed because of right-of-way issues that were not identified in the feasibility studies developed by others. Learning from this, a thorough investigation is now always performed to determine available right-of-way for all feasibility studies. DE is very familiar with Complete Streets minimum design guidelines. Because there are so

many requirements related to Complete Streets, most of these projects will require a complete streets design exception. These design exceptions are relatively simple, but identifying them in the feasibility study allows the design engineers to account for it during the design process. These are just a couple of examples of how our experience with these safety projects brings value to having DE on retainer.

Road Safety

Typically, road safety improvement projects and signing/pavement marking projects are based off of crash frequency and types. These projects will require crash data analysis to justify scope of work and countermeasures. The crash analysis program we have utilized is LADOTD's Highway Crash List Program - Crash1 for state routes and Crash3 for local roads. In addition, DE has utilized the Crash Query Tool that LADOTD is currently implementing along with LADOTD's CATScan Tool to integrate the crash history into level of service and safety analysis for intersections and road segments. DE has become very proficient at using these programs for scope justification and will continue utilizing these tools to assist in developing the LPA's scope.

Having designed over nineteen (19) signing and pavement marking safety projects, DE has developed internal processes for efficiently producing these plan sets. In 2022, DE worked closely with LADOTD in the Final Plans phase of H.013789 Curve Signing & Striping (Evangeline) so that the plan set would become LADOTD's template for similar projects going forward. As technology improves and progresses, DE is utilizing ArcGIS Field Maps for collecting data for these projects. DE can create a sign and pavement marking inventory with geospatial information. Our data collectors can attach photographs and record pertinent information in the forms we created. Not only will our engineers be able to refer back to each location geographically, but this information can also be exported into spreadsheets to aid in the creation of our quantities.

Our design engineering team attended the LTRC course Combating Rural Roadway Departures on 05/12/2022. In this class the following topics were discussed: reducing rural roadway departures (FoRRRwD): Every Day Counts, the four pillars of safety, keeping vehicles on the road, reducing the potential for crashes, minimizing the severity of crashes, and Louisiana's Roadway Departure Implementation Plan. At the end of the course, the team was tasked to conduct a field assessment and use ball banking equipment and evaluated physical issues to recommend proven safety countermeasures. DE is currently utilizing all of the information and recommendations presented from this course in our design of on-going Road Safety projects.

Traffic Engineering

Traffic engineering studies and data collection are components that are not considered by most LPAs as part of the scope of work required in order to complete a project. It is a task that is typically required and an important one as it will need completed at the inception and quickly to not delay the project.

Vectura is knowledgeable of when these traffic engineering studies and data collections are required within the scope of work, as well as when and how they need to be done. The typical situations under this program that traffic engineering is utilized is for include:

- traffic counts
- implementing High Intensity Activated Crosswalk Systems (HAWK)/flashing

- beacons at crossings
- Implementing Rectangular Rapid Flashing Beacon (RRFB) at crossings
- adding crosswalks at the request of the LPA to intersections where they are not present
- ball banking horizontal curves on signing projects for advisory speed plaques.

In the event that the project requires signal warrant analysis, speed studies, or signal operations analysis, we have the relevant traffic engineering experience, staff, equipment, and software to take care of those needs. Vectura provides you with traffic and transportation professionals with longstanding commitments to quality and excellence. Their commitment to the profession is evidenced by the number of PTOEs who will be supporting this project.

DE and Vectura have both performed and collaborated on various types of Traffic Engineering Studies including marked crosswalk warrant analyses for uncontrolled intersections, stop controlled intersections, and mid-block crossings.

Stage 1: Planning/Environmental

The majority of the projects that are typically task ordered in this IDIQ are pedestrian enhancements, sidewalk, signing/pavement marking, and road safety improvement projects, which are normally scoped to be within the existing right of way, therefore requiring minimal Stage 1:Planning/Environmental.

When items such as a Coastal Use Permit and Corps of Engineer Permit are required for projects near rivers or navigable waterways, **ELOS Environmental** has the experience to provide support in proactively coordinating and completing these permits for approval to ensure the project stays on schedule.

A common permit that could also be required under this IDIQ would be any permits needed by the local LADOTD Districts such as right of entries, driveway permits, intersection control device permits, and permit requests for warning signs, school signs, flashing beacons, and speed limit feedback signs on state right of way. These permits will be coordinated with the LPA and District and is something we have completed routinely throughout our previous and current projects.

Stage 3: Design

Surveying Services

DE has learned through our past experiences what surveying services are needed and which types of projects for this IDIQ will require a full survey, partial survey, or no survey at all. This is crucial to the big picture of this IDIQ as it has allowed us to adjust our design and plan formatting accordingly to develop a constructible set of plans, but also allowing the Highway Safety Program to stretch out monies for more projects per IDIQ contract.

When a survey is required, Forte & Tablada has the manpower and experience with LADOTD's Location and Survey section and Road Design section to put together the topographic survey on the proper set of drawings as per the Road Design Plan Preparation Manual. The topographic survey process is aided by multiple robotic units, total stations, GPS equipment, and a terrestrial scanner. If needed, our surveyor can produce LiDAR scanning for aerial and terrestrial uses. Mobile LiDAR scanning is not only a significantly faster means of

collecting survey data, but it also eliminates the need for return trips to collect missed features. Additionally, it lessens the general disruption to the public and significantly reduces our survey crews' exposure to potentially dangerous circumstances, such as busy roadways and highways or waterways. As data is collected, each point is given an attribute code. The feature codes are based on LADOTD standards. If required, feature codes can be added or modified to suit the project. The data is then downloaded directly into the CAD software.

While it may not be common under this IDIQ, if property survey, title research/ updates/take-offs or right of way maps are required for a task order, our surveyor is very familiar with the LADOTD process. We are staffed to accommodate this and our Team's qualifications can be seen in Sections 16 and 17.

Preliminary and Final Plans

The DE team is familiar with the IDIQ's design task order requirements for plan submittals, estimating, and necessary project documentation having worked on 39 highway safety (SRTS/SRTPPP/LRSP) design projects with LADOTD and the LPA over the past 14 years.

This design contract requires a different schedule and pace when compared to the typical LADOTD Road Design submittals process. Currently these Safety Projects require the following submittals: 30% Preliminary Plans, 60% Preliminary Plans, 95% Preliminary Plans, 95% Final Plans, 98% Final Plans, and 100% Final Plans. The 30% Preliminary Plans submittal was recently added to this submittal process. These plans are essentially the survey and title sheet. It is used to determine if there are any right-of-way issues at the earliest point in the design process. This also allows all the stakeholders to better discuss the scope of the project at the Stakeholders Meeting. The 60% Preliminary Plans submittal shows a general layout of the project and is used for the Environmental Review. In cases when drainage is needed, the preliminary drainage design is included along with the calculations in this 60% Preliminary Plan submittal, which is sent to the LADOTD Hydraulics section for review.

This condensed time frame requires a very "final" set of plans by the 95% Preliminary Plans submittal in order to stay on schedule. This means the consultant on board must be able to supply the dedicated manpower and time to this Program to keep these design projects on the fast track for each fiscal year. With our staff and knowledge, we are continuously up for the challenge and our engineers and CAD technicians know the expectancy with these projects whereby giving us a strong advantage. Our project schedules can be viewed on the next page and will show our familiarity for the different types of projects to be anticipated in this IDIQ.

On the design side, typical highway safety design projects under this IDIQ will require "retrofitting" elements into existing conditions and fit within a small budget. This is a task where our team thrives having retrofitted sidewalks over existing swales, specially designing handicapped curb ramps at intersections where PED-01 standards cannot be used and retrofitting pedestrian signal heads with APS on existing traffic signal systems. This experience also becomes especially important when developing the engineer's opinion of probable costs, as this knowledge assists in developing more accurate unit pricing.

When looking through our project experience, you will see a small preview of what we have completed to date. What you will not see are the efforts put forth to successfully complete and receive approval on in developing technical

specifications.

Since this program's inception, DE has been assisting LADOTD on the further development of the plans utilized for these Safety Projects. During the development of the 100% Final Plans for the Curve Signing and Striping (Evangeline) Project - H.013789, DE worked closely with LADOTD to develop a template for the layout and format of future signage and striping plan sets developed for the Safety Program. Numerous elements from DE's plans for this project were utilized as the template for all future signing and striping safety projects going forward.

To date, we have created 37 "TS" technical specifications that were required to incorporate non-standard items and are currently working on new TS specifications for ongoing projects as well. The knowledge and experience for this cannot be underestimated considering how quickly they need to be done within the schedule and how much they can delay a project if they are not ready. The specifications that our team has developed are as follows:

- 16 specifications for traffic including for solar powered flashing beacons, High Intensity Activated Crosswalk Systems (HAWK), Controller Cabinets and Foundations, Controller foundations, Rectangular Rapid Flashing Beacon (RRFBs), and other miscellaneous conduit items.
- 2 specifications for drainage trench drains
- 1 for concrete sidewalk pavers and 1 for integrally colored Portland
- Cement
- 5 for ADA compliance including handrails, composite boardwalk, and
- special detectable warning systems
- 12 for miscellaneous items such as wooden bollards, decorative signage
- posts, wheel stops, adjusting valves, utility boxes or cleanouts, special condition paving under trees, and street name tiles.

We are also well versed on the following:

- US Access Board's PROWAG Guidelines
- ADA Standards for Accessible Design
- AASHTO Guide for the Development of Bicycle Facilities
- Guide for the Planning, Design, and Operation of Pedestrian Facilities
- LADOTD's EDSMs, Traffic Engineering Manual, and TSI Standards
- LADOTD's weighted averages and the variances on projects similar in this
- Recent standard plan and special detail updates (especially PED-01)

Stage 5: Construction

Construction Support/Construction Related Engineering and Shop Drawings

After the design is complete, the project will be let by LADOTD to move into the construction phase. Prior to construction and contract award, the DE team will review the construction bid for any irregularities and for comparison to our engineer's opinion of probable cost to verify it is within the allowable range overrun or underrun. After the bid review is complete, we will submit our recommendation along with the LPA for LADOTD's concurrence to accept or reject bids.


Over the past 14 years, we have had the opportunity to serve as the CE&I consultant for 19 LADOTD SRTS, SRTPPP, and LRSP projects. Our involvement as the construction supporting designer in all of these projects has provided us with comprehensive knowledge and expertise in LADOTD CE&I processes. Our extensive previous work experience with LADOTD demonstrates our deep understanding of the intricacies involved in CE&I operations within the department. Although CE&I is not a part of this IDIQ, the construction support from the designer is essential. Due to the variety of project types under this IDIQ and the special cases that come with these projects, questions will arise and the designer must be knowledgeable of the project, its history, and its intent. The designer must be accessible and responsive to ensure a smooth construction process.

This became evident during the construction of H. 012473 – Zachary Taylor & Marconi Drive Sidewalks project. For this project, protection of the 100+ year old oak trees along the project length was paramount. DE provided assistance during the initial construction layout of the path to ensure the protection of these trees. In addition, DE provided assistance on the construction of the proposed boardwalk because there was some concern on the type of composite material used vs. the stringer spacing and installation methods used by the contractor. DE assisted LADOTD's CE&I consultant on the review of these concerns and provided guidance on the design concept.

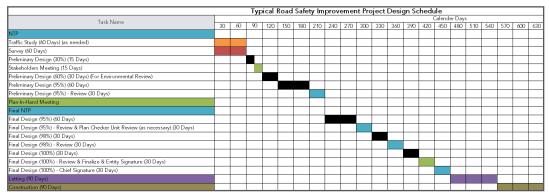
In addition, having written numerous special TS specifications ourselves and seeing these items go to construction, DE is accustomed to reviewing shop drawings for special items and are aware of the time sensitivity to the contractor to have these shop drawings approved.


Awareness, responsiveness, and accessibility are attributes our team takes pride in. Essentially, during CE&I, the DE team will be able to assist as an extension of the LPA and LADOTD to coordinate any issues with the contractor, LADOTD District, and LPA as needed.

...AND TOGETHER
WE WILL MAKE A SAFER
LOUISIANA.









S

C

afety

S

Φ

0

S

arion:

Ď

ed S

nticipat





19. Workload:

Firm(s) ALL FIRMS MUST BE REPRESENTED IN THIS TABLE	Past Performance Evaluation Discipline(s) *	Contract Number and State Project Number	Project Name	Remaining Unpaid Balance**
		Contract No. 4400019870	IDIQ for Design of Safety Projects (Districts 03, 07 and 08)	
		Contract No. 4400019870 H.013722	Morgan City Sidewalks and Shared Use Path	\$283,177
		Contract No. 4400019870 H.013716	US 167: Camellia Blvd Churchill Dr. (LAF)	\$101,218
		Contract No. 4400019870 H.013083	Jefferson Island Sidewalks, Iberia Parish	\$8,866
digital	Other (Safety Program - SRTPP)	Contract No. 440009870 H.011196	Lake Charles SRTS Proj Barbe Elementary	\$49,710
engineering		Contract No. 4400015487	IDIQ for Design of Safety Projects (Districts 02, 61 and 62)	
		Contract No. 4400015487 H.013090	Gretna Downtown Pedestrian Improvements	\$14,546
		Contract No. 4400015487 H.015010	Local Road Striping & Signing (Bossier)	\$129,910
		Contract No. 4400015487 H.013094	Broad St Read Blvd. Ped Improvements	\$16,434
		Contract No. 4400015487 H.013719	US61 @ I-10 EB Off Ramp Ped Impr (NO)	\$56,072
	Road, Bridge	H.005734.5	LA 447 Corridor Improvements	\$379,732
	Bridge, Survey	H.011965.6	LA 47:IWGO Bridge Rehab	\$55,218
FORTE &		H.009859.5	Load Rating Retainer - Load Rate Statewide Bridges	\$456,564
TABLADA		H.000303.6	Load Rating Retainer - Danziger Bridge Rehab	\$12,249
	Bridge	H.009730.5	Load Rating Retainer - T-1 Steel Weld Inspections	\$15,710
		H.015228.5	Load Rating Retainer - LA 70: Sunshine Bridge	\$329
		H.015341	D61 (EBR): IIJA Off-System Bridge Replacement	\$279

		H.014261	Off-System Highway Bridge Program, Ouachita Parish	\$92,995
		H.014261	Off-System Highway Bridge Program, Rapides Parish	\$12,546
	Bridge, Survey,	H.014261	Off-System Highway Bridge Program, East Baton Rouge Parish	\$94,154
	Environmental	H.014981.5	OSBR Hosston River Road over Kelly Bayou	\$63,885
		H.014989.5	OSBR Neff Lane over Wind Creek	\$67,324
FORTE &		H.014990.5	OSBR South Tiger Bend Road and East Achord Road Bridges	\$124,600
TABLADA	Right-of-Way	H.013954, H.013979, H.013985, H.013992, H.013994, H.013995, H.013990	Rural Bridge Replacement Initiative	\$666,810
	Survey	H.011684.5	LA 327 Spur: Staring Lane Extension Route LA 327-S	\$50,279
		H.014416	LA 3125 at LA 3274 Roundabout	\$16,572
		H.012563.5	LA 73 Bayou Manchac Bridge	\$18,049
		H.010616	I-20: LA 544 Overpass Replacement	\$120,664
		H.005168.2	New Orleans Rail Gateway Jefferson Highway EA	\$51,079
$\nabla \nabla$	Traffic	H.005168.2	New Orleans Rail Gateway Avondale EA	\$144,494
		H.004791	Belle Chasse Bridge & Tunnel Replacement PPP	\$14,740
VECTURA		H.012030.5	KCS RR Overpasses HBI	\$28,026
	CE&I	H.007160	EBR Computerized Traffic Signal, Ph VB	\$49,600
	ITS	H.011504.5	Alexandria ITS Phase 2	\$54,179
6		Contract No. 4400025041 State Project No. H0153333	D62: IIJA OFF-SYS BRIDGE REPLACEMENT PGM	\$123.00
ELOS	Environmental	Contract No.4400019314 State Project No. H014267.5	DOTD Savanne Road Bridge	\$12,697
MLLUJ		State Project No. H.014265	DOTD N River Road Bridge	\$11,546



Environmental

Contract No. 440001759717		
State Projects (35 Structures)	DOTD Rural Bridge Replacement Initiative	\$8,232
Districts 03, 07, 61 and 62		
Contract No. 4400019337Multiple State Project Nos. Districts 08, 58 and 05;	DOTD Phase II Rural Bridge Replacement Initiative	\$22,913.31

20. Certifications/Licenses:





















Digital Engineering & Imaging, Inc.

























Digital Engineering & Imaging, Inc.























Digital Engineering & Imaging, Inc.







21. QA/QC Plan:


If the advertisement requires submission of a QA/QC plan, include it here. Otherwise, leave this section blank. If a QA/QC plan is included in this section and was not required by the advertisement, it will be redacted.

22. <u>Sub-consultant information:</u>

Firm Name (Name must match as registered with Louisiana's Secretary of State)	Address	Point of Contact and email address	Phone Number
Forte & Tablada, Inc.	9107 Interline Avenue Baton Rouge, LA 70809	Russell J. "Joey" Coco, Jr., PE, MBA <u>jcoco@forteandtblada.com</u>	225.927.9321
Vectura Consulting Services, LLC	4467 Bluebonnet Blvd., Ste. A Baton Rouge, LA 70809	Sheelagh Brin Ferlito, P.E., PTOE bferlito@vecturacs.com	225.223.6685
ELOS Environmental, LLC	607 W. Morris Ave. Hammond, LA 70403	Lucas Watkins lwatkins@elosenv.com	985.662.5501

23. Location:

If location is an evaluation criterion for this advertisement and the prime consultant intends to establish a local presence, describe the plan for doing so. Otherwise, leave this section blank. Any information included in this section will be redacted if not required by the advertisement.



DIGITAL ENGINEERING | dedicated engineering for better communities

LADOTD S.P. H.012473.5-1

Zachary Taylor & Marconi Drive Sidewalks

Local Roads Safety Program